U.S.ARMY

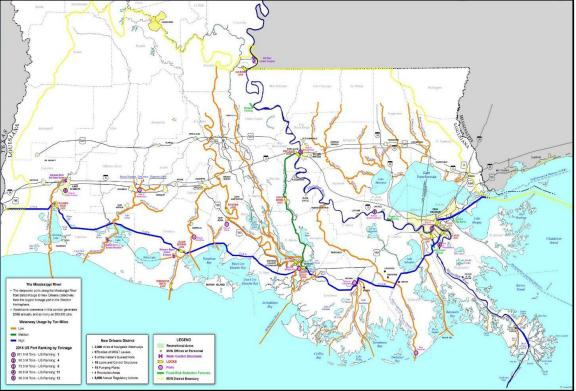
OVERVIEW OF NEW ORLEANS DISTRICT PORTFOLIO



NEW ORLEANS DISTRICT NAVIGATION PROJECTS

2,800 Miles of navigable waterways

- 400 Miles of deep draft channels
- 2,400 Miles of shallow draft channels
- 5 of the nation's 15 busiest ports
- 18 Locks and Control Structures

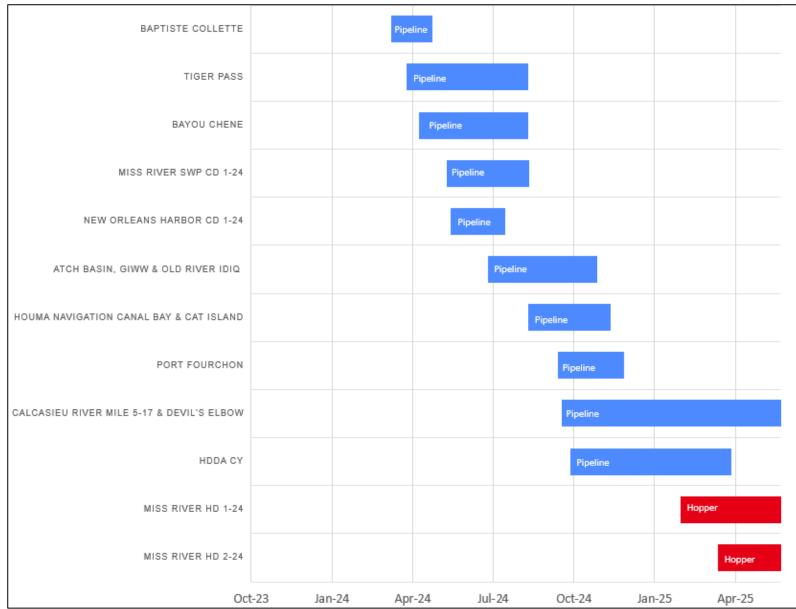




FY 2024 MVN PLANNED WORK GANTT CHART



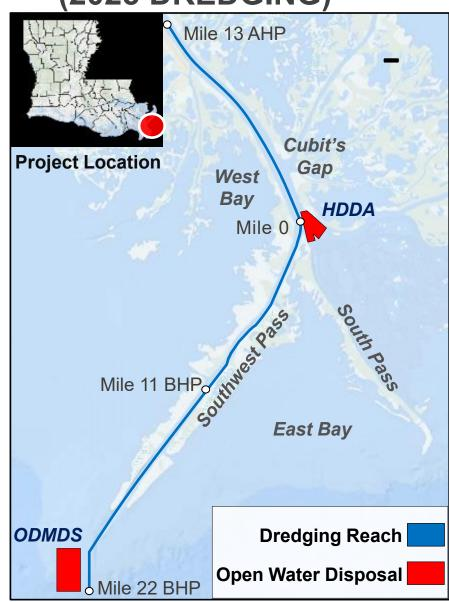
2





PLANNED WORK – MISSISSIPPI RIVER, SOUTHWEST PASS HOPPER DREDGE #1-24 & #2-24 (2025 DREDGING)





LOCATION: Southwest Pass **DREDGE TYPE:** Hopper PLACEMENT: Open Water (HDDA & ODMDS) QUANTITY: 10M cy DEPTH: -50 to -56ft MLLW **BUSINESS TYPE: Unrestricted #1-24 SWP & Secondary Dredging Regions:** ADVERTISE: Dec 2023 **BID OPENING: May 2024**

COMMENCE DREDGING: Feb 2025 SWP

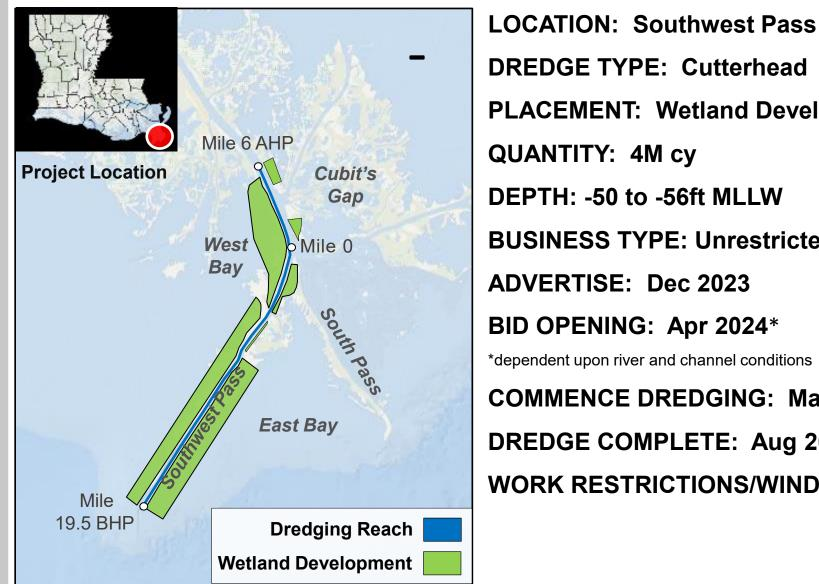
#2-24 SWP & Gulfport Bar Channel: ADVERTISE: Dec 2023 BID OPENING: Jun 2024

COMMENCE DREDGING: Mar 2025 SWP



PLANNED WORK – MISSISSIPPI RIVER, SOUTHWEST PASS CUTTERHEAD



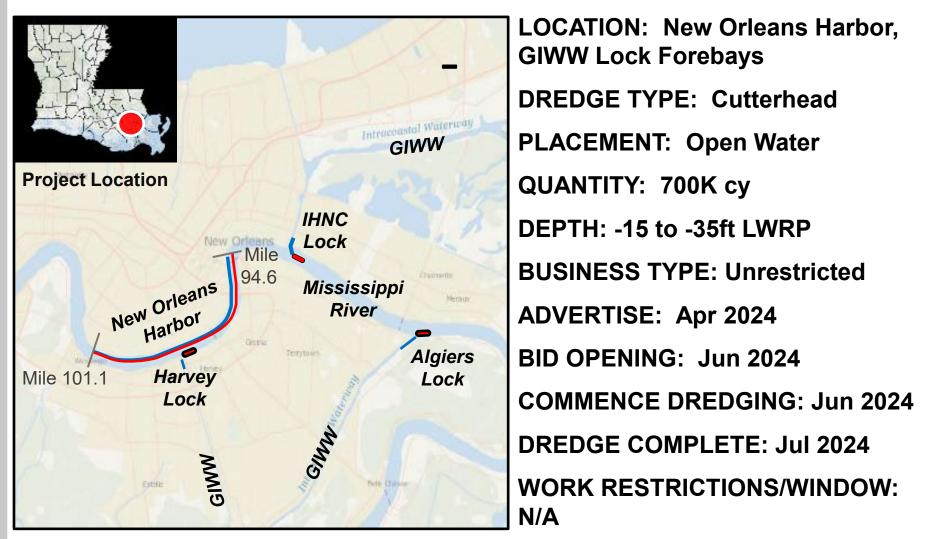


DREDGE TYPE: Cutterhead **PLACEMENT: Wetland Development** QUANTITY: 4M cy DEPTH: -50 to -56ft MLLW **BUSINESS TYPE: Unrestricted** ADVERTISE: Dec 2023 **BID OPENING: Apr 2024*** *dependent upon river and channel conditions **COMMENCE DREDGING: May 2024** DREDGE COMPLETE: Aug 2024 WORK RESTRICTIONS/WINDOW: N/A



PLANNED WORK – MISSISSIPPI RIVER, NEW ORLEANS HARBOR

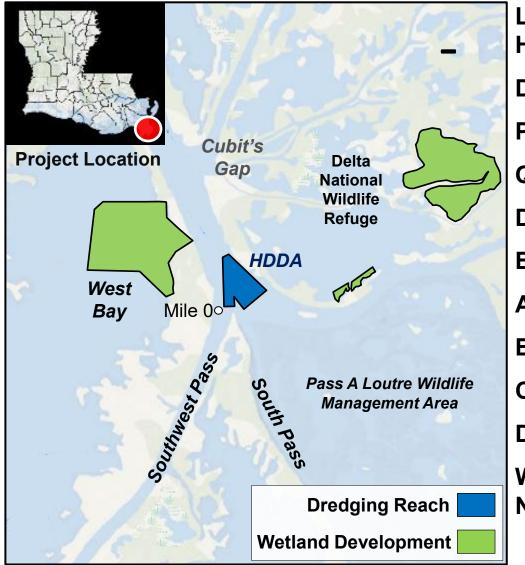






PLANNED WORK – MISSISSIPPI RIVER, HEAD OF PASSES, HOPPER DREDGE DISPOSAL AREA (HDDA)





LOCATION: Head of Passes, Hopper Dredge Disposal Area **DREDGE TYPE:** Cutterhead **PLACEMENT: Wetland Development** QUANTITY: 8M cy DEPTH: -33.5 to -50ft MLLW **BUSINESS TYPE: Unrestricted ADVERTISE: Jun 2024 BID OPENING: Aug 2024 COMMENCE DREDGING: Oct 2024** DREDGE COMPLETE: Mar 2025 WORK RESTRICTIONS/WINDOW: N/A



PLANNED WORK – CALCASIEU RIVER

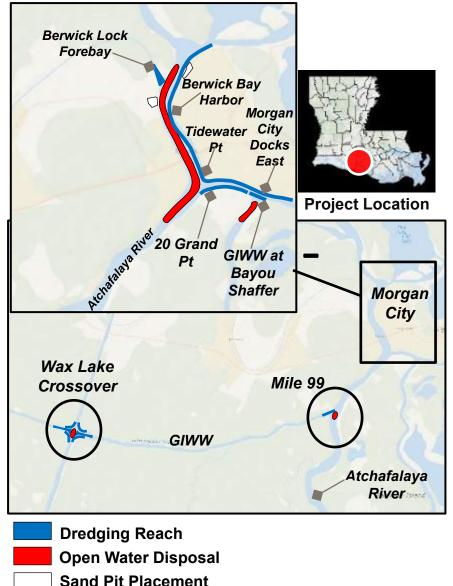




U.S.ARMY

PLANNED WORK – ATCHAFALAYA BASIN, GIWW AND MISC. PROJECTS IDIQ





LOCATION: Berwick Bay Harbor, Berwick Lock, Tidewater Point, 20 Grand Point, Morgan City Docks East, Mile 99, GIWW at Bayou Shaffer, Wax Lake Outlet (continued on next slide)

DREDGE TYPE: Cutterhead

PLACEMENT: Open Water and Sand Pits

QUANTITY: 1.2M cy

DEPTH: -6 to -15ft NGVD

BUSINESS TYPE: Unrestricted

ADVERTISE: May 2024

BID OPENING: Jun 2024

COMMENCE DREDGING: Jul 2024

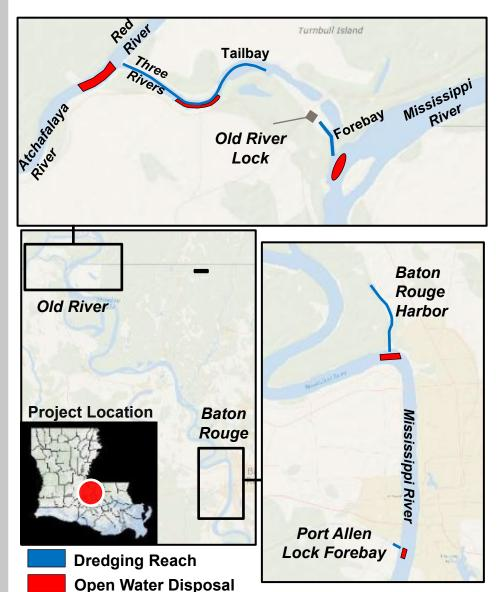
DREDGE COMPLETE: Oct 2024

WORK RESTRICTIONS/WINDOW: N/A



PLANNED WORK – ATCHAFALAYA BASIN, GIWW AND MISC. PROJECTS IDIQ (CONTINUED)





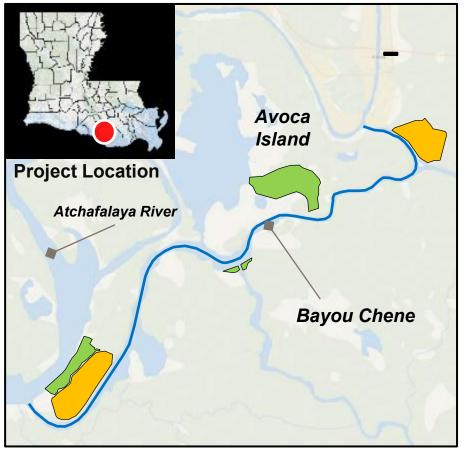
LOCATIONS: Port Allen Lock Forebay, Baton Rouge Harbor (Devil's Swamp), Three Rivers, Old River Lock Forebay and Old River Lock Tailbay

*See previous slide for dredging information



PLANNED WORK – ATCHAFALAYA RIVER, BAYOU CHENE





LOCATION: Bayou Chene

DREDGE TYPE: Cutterhead

PLACEMENT: Marsh Creation, CDF (Confined Disposal Facility)

QUANTITY: 3M cy

DEPTH: -20ft MLG

BUSINESS TYPE: Unrestricted

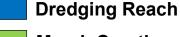
ADVERTISE: Feb 2024

BID OPENING: Mar 2024

COMMENCE DREDGING: Apr 2024

DREDGE COMPLETE: Aug 2024

WORK RESTRICTIONS/WINDOW: N/A

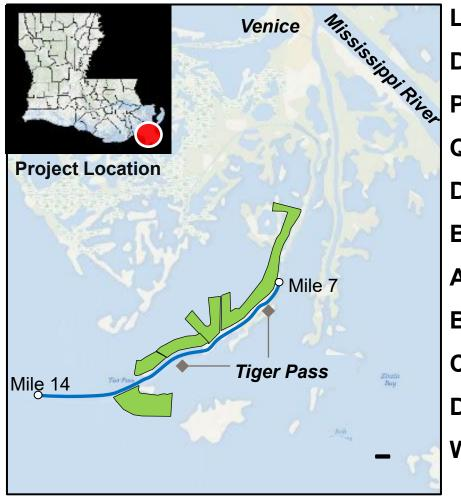






PLANNED WORK – OUTLETS AT VENICE, TIGER PASS





LOCATION: Tiger Pass **DREDGE TYPE:** Cutterhead **PLACEMENT: Wetland Development** QUANTITY: 1.7M cy DEPTH: -14 to 16ft MLG **BUSINESS TYPE: Unrestricted** ADVERTISE: Jan 2024 **BID OPENING: Feb 2024 COMMENCE DREDGING: Apr 2024** DREDGE COMPLETE: Aug 2024 WORK RESTRICTIONS/WINDOW: N/A

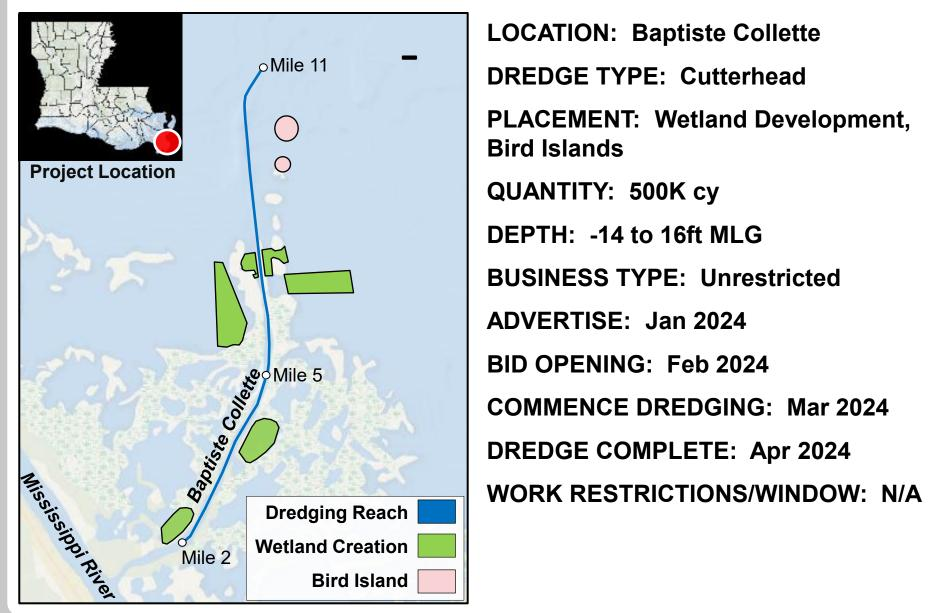




PLANNED WORK – OUTLETS AT VENICE, BAPTISTE COLLETTE



12

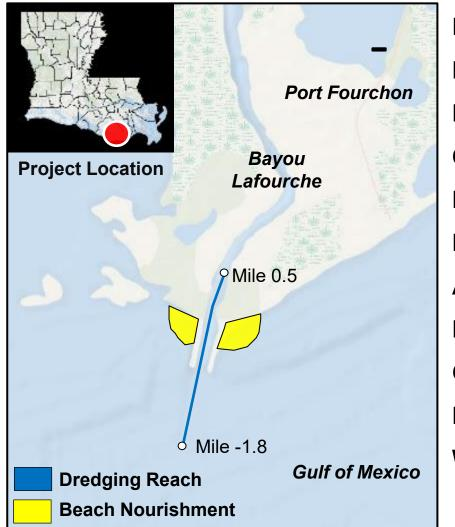




PLANNED – BAYOU LAFOURCHE



13



LOCATION: Bayou Lafourche DREDGE TYPE: Cutterhead **PLACEMENT: Beach Nourishment** QUANTITY: 400K cy DEPTH: -24 to -30ft MLG **BUSINESS TYPE: Unrestricted** ADVERTISE: Apr 2024 **BID OPENING: Jul 2024** COMMENCE DREDGING: Sep 2024 DREDGE COMPLETE: Nov 2024 WORK RESTRICTIONS/WINDOW: N/A



PLANNED WORK – HOUMA NAVIGATION CANAL, TERREBONNE BAY



