WEDA GULF COAST CHAPTER ANNUAL MEETING

What's Going on in the Mobile District Dredging World

8 NOVEMBER 2022

JUSTIN S. MCDONALD, P.E.







What's Going on in the Mobile District Dredging World Outline



MOBILE HARBOR DEEPENING & WIDENING

- Plan and Schedule
- Pipeline Challenges
- Beneficial Use Placement

MISSISSIPPI COASTAL IMPROVMENTS PROGRAM (MsCIP)

- Overview of MsCIP
- Projects Included within the Bipartisan Infrastructure Law
- Coast-wide Beach and Dune Ecosystem Restoration Projects
 - Potential Borrow Source and Placement Challenges
- Deer Island Ecosystem Restoration Project

FEEDBACK



Mobile Harbor Approved Plan



- Channel Deepening: 50 feet Bay/ 52 feet Bar
- Channel Widening: 3 mi. long, 100 ft wide* 🔕
- ☐ Turning Basin Modification <a>[
- Bar Channel Bend Easing 🗿



CONSTRUCTION STATUS

- Project Partnership Agreement (PPA): 17 Jun 2020
- First Contract (Phase 1) Awarded: 28 Sep 2020
- Second Contract (Phase 3) Awarded: 21 Apr 2021
- Third Contract (Phase 4) Awarded: 11 Jul 2022



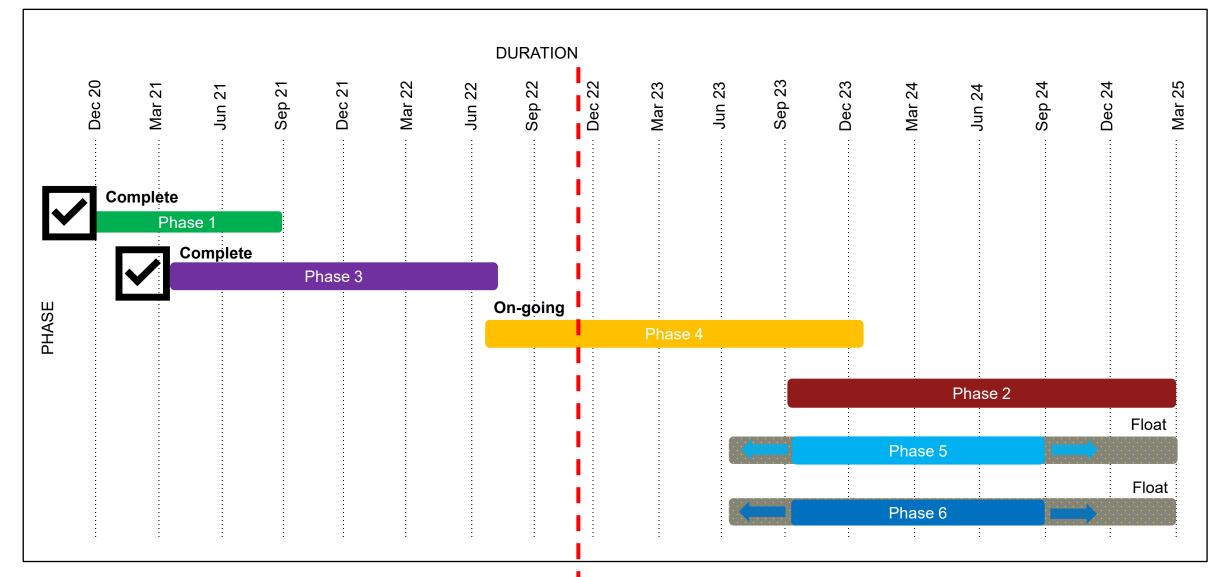
CONSTRUCTION PHASING			
Phase 1: Bar Channel Deepening (Complete)	2.6 MCY		
Phase 2: Bar Channel & Bend Easings to 52' plus Widener	6.4 MCY		
Phase 3: Deepening Lower Bay Channel (Complete)	6.4 MCY		
Phase 4: Deepening remainder of Lower Bay Channel and portion of Upper Bay Channel (Ongoing)	6.4 MCY		
Phase 5: Deepen Upper Bay Channel (Relic Shell)	4.3 MCY		
Phase 6: Turning Basin	1.5 MCY		

TARGET CONSTRUCTION SCHEDULE				
Phase 1	FY20 (Sep 2020)	6-9 month effort		
Phase 2	FY23 (3 rd quarter)	12-18 month effort		
Phase 3	FY21 (3 rd quarter)	12-18 month effort		
Phase 4	FY22 (3 rd quarter)	12-18 month effort		
Phase 5&6	FY23-FY24	10-12 month effort		



Mobile Harbor Construction Schedule







Mobile Harbor Pipeline Crossings

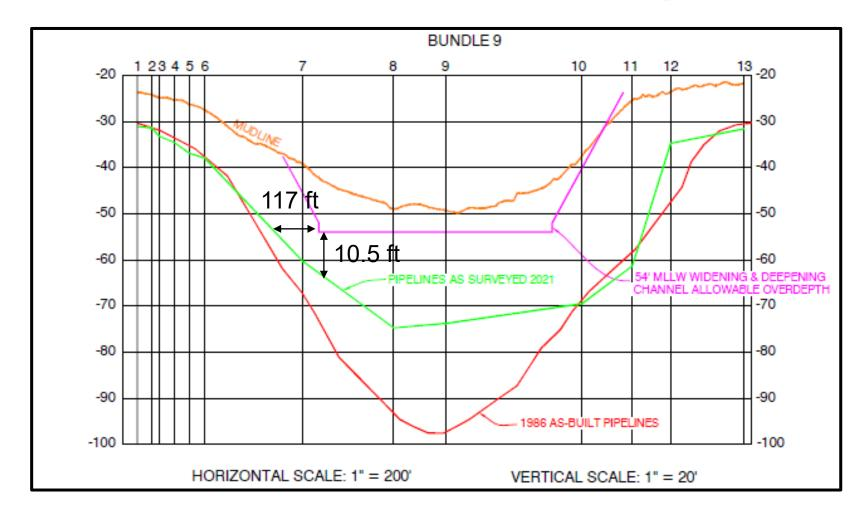






Mobile Harbor Pipeline Crossings – Bundle 9





Description/Function

- Fuel/Production Gas Pipelines for Offshore Gathering System
- Located in Widener of Phase 2

Survey Comments

 Concern Area: Bottom corner of dredging template on west side, per W&T Offshore Survey

$$V = 10.5 \text{ ft}$$

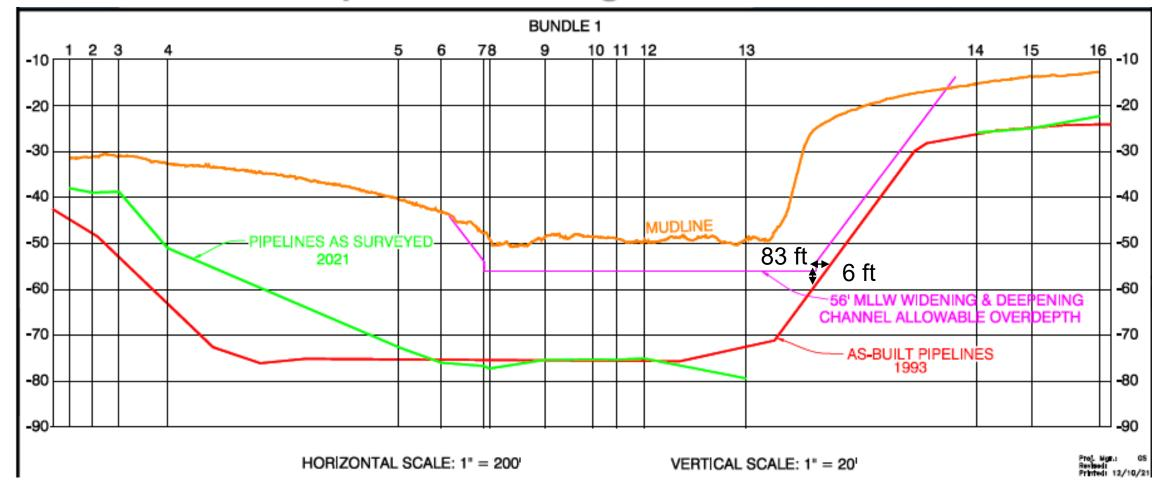
H = 117 ft

Orange = Mudline
Pink = Dredge Template
Green = 2021 Survey
Red = As-built Survey



Mobile Harbor Pipeline Crossings – Bundle 1





Description/Function

- Gas/Water Pipelines for Offshore Gathering System
- Located in Bar Channel of Phase 2

Survey Comments

 Concern Area: east side of dredging template, per As-built Survey

$$V = 6 \text{ ft}$$

H = 83 ft

Orange = Mudline Pink = Dredge Template Green = 2021 Survey Red = As-built Survey



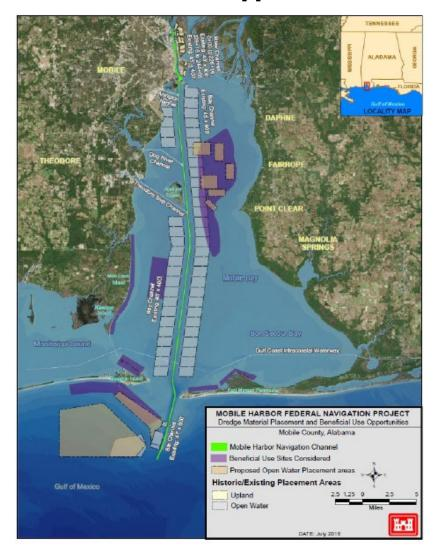
Mobile Harbor Dredged Material Placement



New Work Placement Sites



Beneficial Use Opportunities



Proposed Placement for New Work Material:

- Formerly mined relic shell area (~5MCY)
- □ ODMDS (~20MCY)
- Beneficial Use Sites (~1.5MCY)

Environmental Requirements:

- All environmental requirements have been satisfied to date.
- Required for Compliance: Turbidity Monitoring
- Required for Information:
 Collection of Non-Compliance
 Data (DO, salinity, temp., etc)



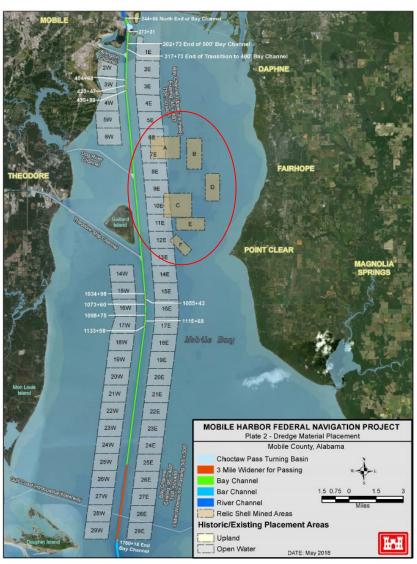


Mobile Harbor

Beneficial Use Relic Shell Mined Areas



Placement Areas



Relic Shell Placement (Phase 5):

- □ 5 placement areas
- □ Water depths shallow (~9 to 14 ft deep)
- □ Target lift thickness 1.5ft (not to exceed 3ft)
- Material from Upper Bay Channel:
 - Primarily poorly graded fine to coarse sands with varying amounts of silt, clay, and gravel (SP, SW, SM, SC) with occasional clay lenses

	Area (acres)	Estimated Site Placement Capacity (CY)	Estimated New Work Dredged Volume (CY)	Approximate Distance (ft)
A ¹			0	10,000
В	920	2,226,000	1,237,000	18,000
С	1306	3,161,000	1,756,000	12,000
D	770	1,863,000	1,035,000	22,000
Е	702	1,699,000	944,000	16,000
F	403	975,000	542,000	12,000
Total	4101	9,924,000	5,514,000	

Notes:

- 1) Area A is located within the bounds of existing open water placement sites used for operation and maintenance material and was therefore not considered here for new work.
- 2) The volumes are computed based on a relative difference in surface area. These placement volumes do not reflect the available capacity based on the 3 foot tolerance.

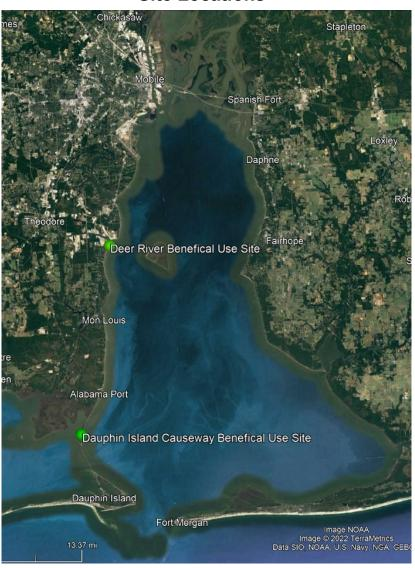
U.S.ARMY

Mobile Harbor



Beneficial Use through NFWF and RESTORE Projects

Site Locations





Deer River
(Mobile Bay National Estuary Program)

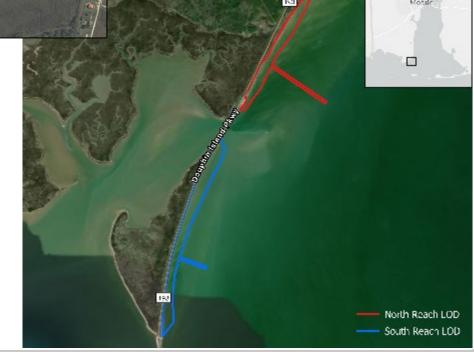




Dauphin Island Causeway Site (Mobile County)





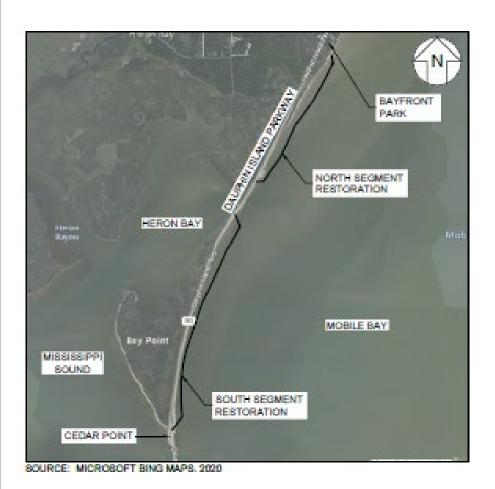


U.S.ARMY

Mobile Harbor



Beneficial Use Dauphin Island Causeway Project



Dauphin Island Causeway (Phase 6):

- □ Objective is to get material to the site
- □ 2 placement areas North and South of Jemison's
- Oyster Habitat nearby
- □ Water depths shallow (~ 2 to 10 ft deep)
- □ Distance from turning basin down the channel ~ 25 miles
- □ Channel to the placement areas ~6 miles
- Material from Turning Basin:
 - Historical predominantly sandy/coarse grained materials (SP, SW, SP-SM, SM)
 - Cores available for viewing

Environmental:

- □ Pre/Post Surveys
- □ Turbidity Monitoring



Mobile Harbor

General Discussion

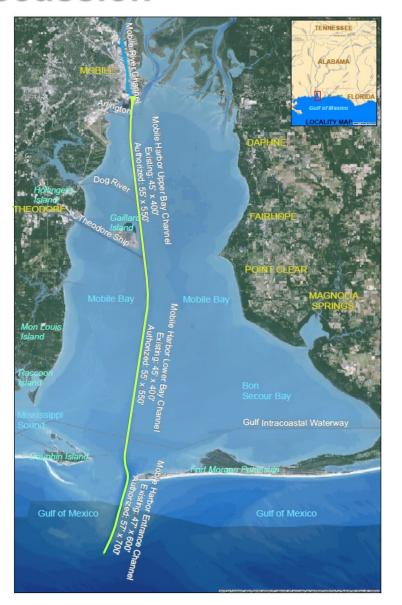


PIPELINE CROSSINGS CONSTRUCTIBILITY

- Tolerance Zones Horizontal & Vertical Offset
- Limitations/Constraints
- Industry Standards

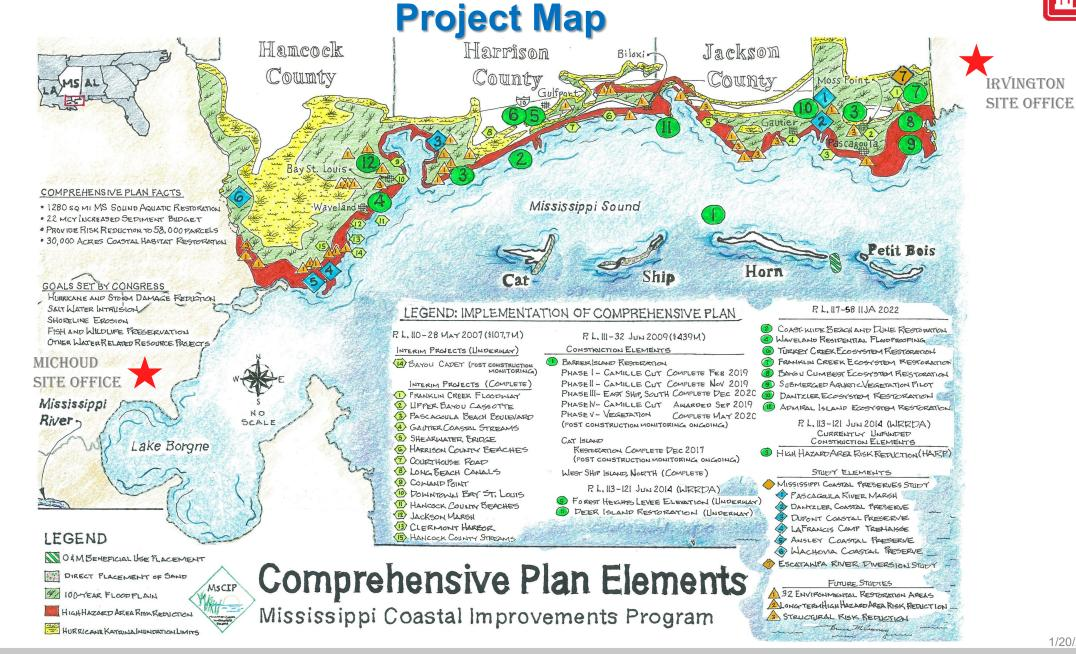
BENEFICIAL USE CONSTRUCTIBILITY

- Relic Shell Mined Area Lift Thickness
- Dauphin Island Causeway (Beneficial Use)
- Bid Schedule
- Limitations/Constraints
- Other
- PHASING ADJUSTMENTS
- GENERAL INDUSTRY CONCERNS



MsCIP



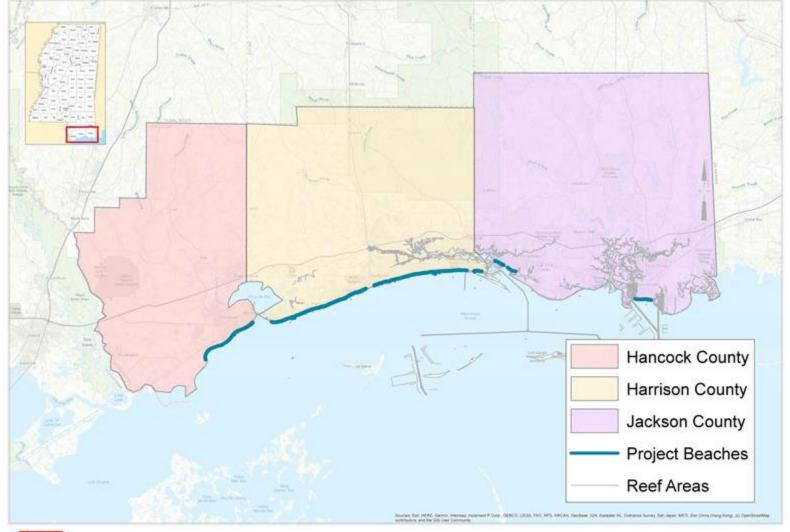


U.S.ARMY

MsCIP

Coast-wide Beach and Dune Ecosystem Restoration







Coast-wide Beach and Dune Ecosystem Restoration

Mississippi Coastal Improvements Program Hancock, Harrison, and Jackson Counties, MS



Coast-wide Beach and Dune Ecosystem Restoration **Hancock County, MS**



- 8 miles of beach and dune enhancement, including vegetation
- Dune height = 2 ft
- Dune width = 60 ft.
- Total Quantity = 700,00 CY

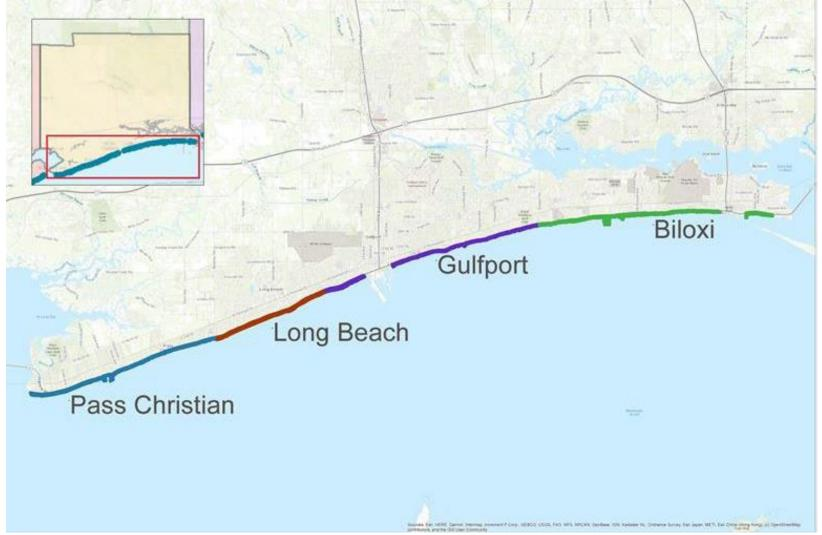




Coast-wide Beach and Dune Ecosystem Restoration Harrison County, MS



- 27 miles of beach and dune enhancement, including vegetation
- Dune height = 2 ft
- Dune width = 60 ft.
- Total Quantity = 1,500,000 CY

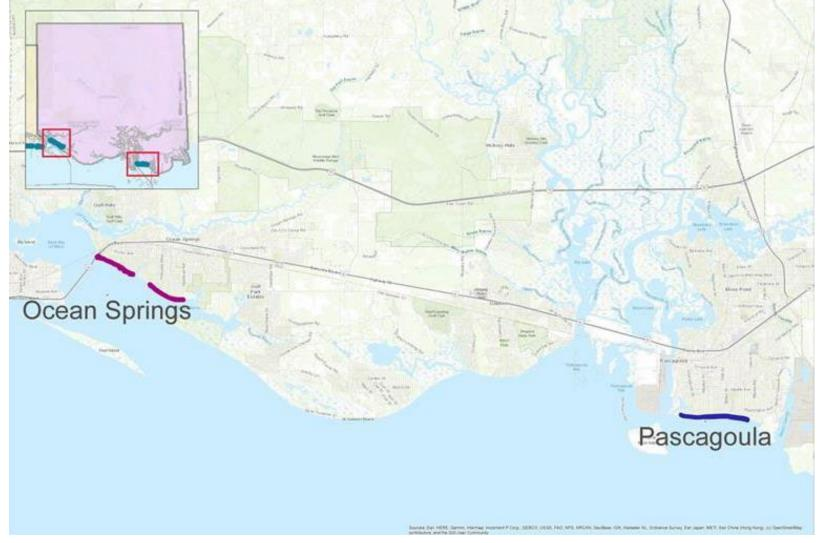




Coast-wide Beach and Dune Ecosystem Restoration Jackson County, MS



- 27 miles of beach and dune enhancement, including vegetation
- Dune height = 2 ft
- Dune width = 60 ft.
- Total Quantity = 500,000 CY





Coast-wide Beach and Dune Ecosystem Restoration







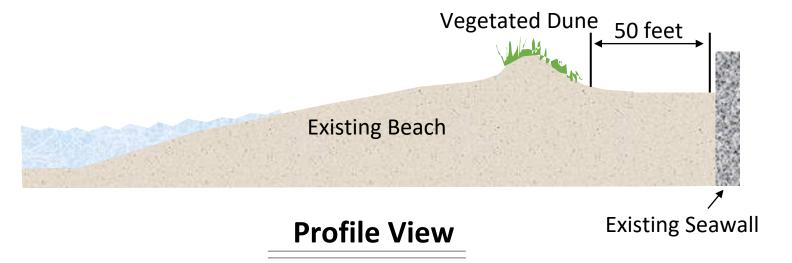
Coast-wide Beach and Dune Ecosystem Restoration

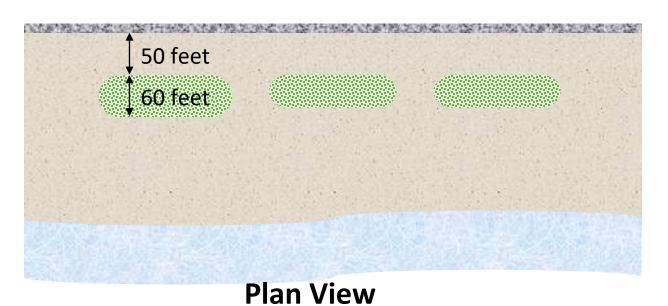
Mississippi Coastal Improvements Program (MsCIP) Hancock, Harrison, and Jackson Counties, MS



Coast-wide Beach and Dune Ecosystem Restoration Profile and Plan Views





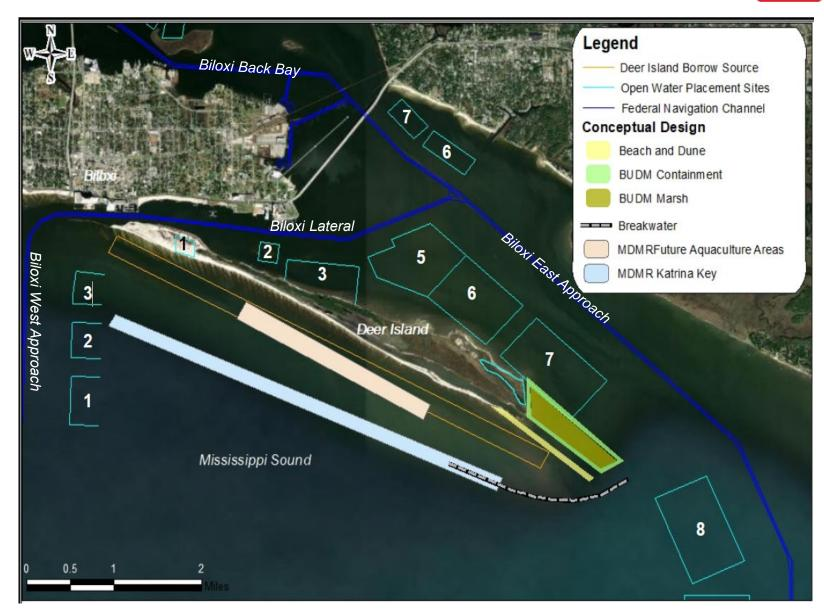




Deer Island Ecosystem Restoration



- 400 acres of beach/dune, wetland, and maritime forrest habitat creation
- 1 mile of offshore breakwater
- Total quantity = 2,500,000 CY







OPPORTUNITIES TO INFLUENCE?