GALVESTON DISTRICT OVERVIEW

WEDA - GULF COAST CHAPTER

November 13, 2019

COL Timothy Vail
District Commander, Galveston District
U.S. Army Corps of Engineers







US Army Corps of Engineers
BUILDING STRONG®

GALVESTON DISTRICT MISSIONS



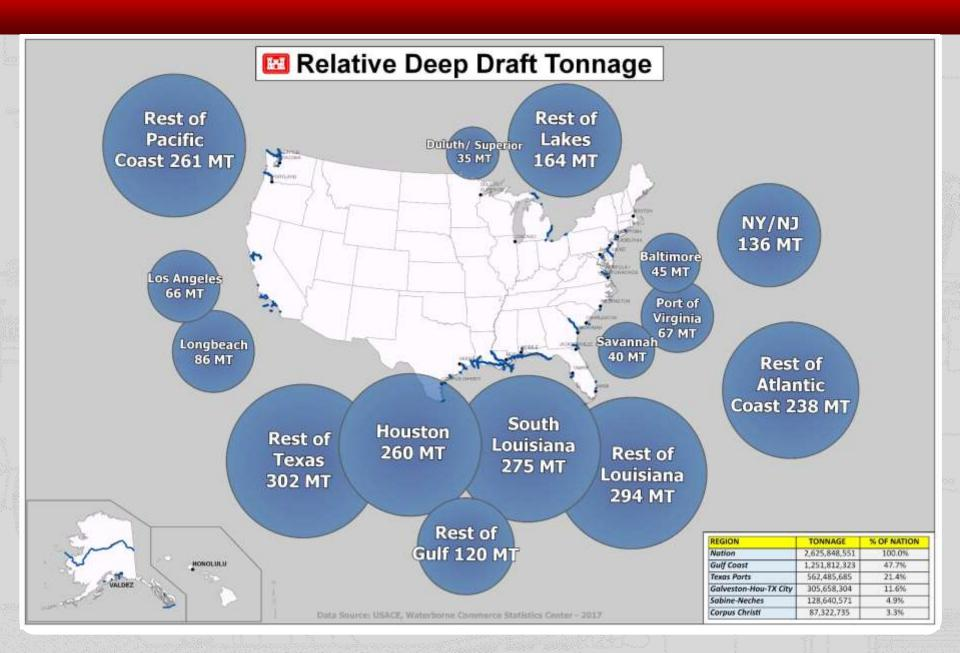


U.S.ARMY

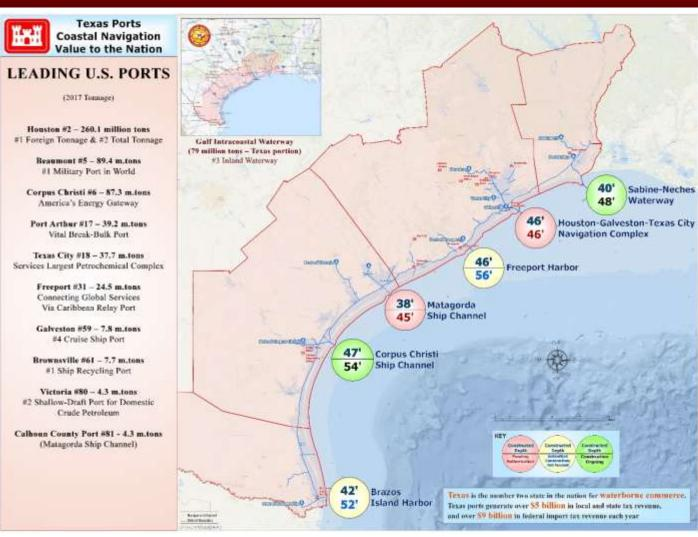
- ~475 full time employees
- 50,000 sq-mile district boundary
- Galveston District Missions
 - Navigation
 - Flood Risk Management
 - Regulatory
 - Emergency Management
 - Environmental Restoration
- 18 Counties Coastal Bay Estuaries
- Texas Ports and Waterways moved 600M+ tons of Commercial Cargo during 2017
- Maintenance Dredge 20 30MCY per year
- Two (2) New Work dredging projects underway
- 3 Strategic Ports



NATIONAL DEEP DRAFT TONNAGE



GALVESTON DISTRICT O&M NAVIGATION PROGRAM

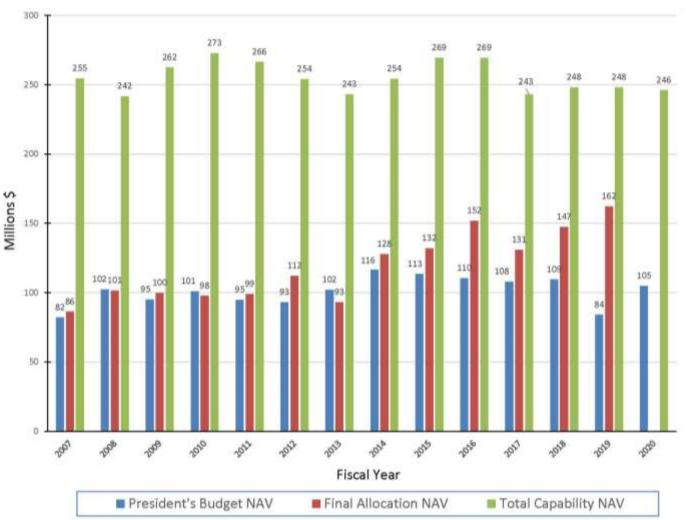


- Monitor and maintain over 1,000 miles of navigation channels and waterways
- Dredge ~25 million cubic yards per year
- 10 Major Texas maritime Ports
- Gulf Intracoastal Waterway connects Ports
- 3 Strategic Ports
- Texas Ports and Waterways moved >600M tons of Commercial Cargo during 2017
- 21.4% of Nation's Tonnage through Texas Ports
- 29.2% of Nation's Exports through Texas Ports
- 11.6% of Nation's Tonnage through Galveston Entrance





GALVESTON DISTRICT O&M NAVIGATION FUNDING HISTORY







GALVESTON DISTRICT O&M NAVIGATION FUNDING HISTORY

Fiscal Year 2019

Total Available Reg: \$182,410,000
 Total Available Supp: \$75,710,000

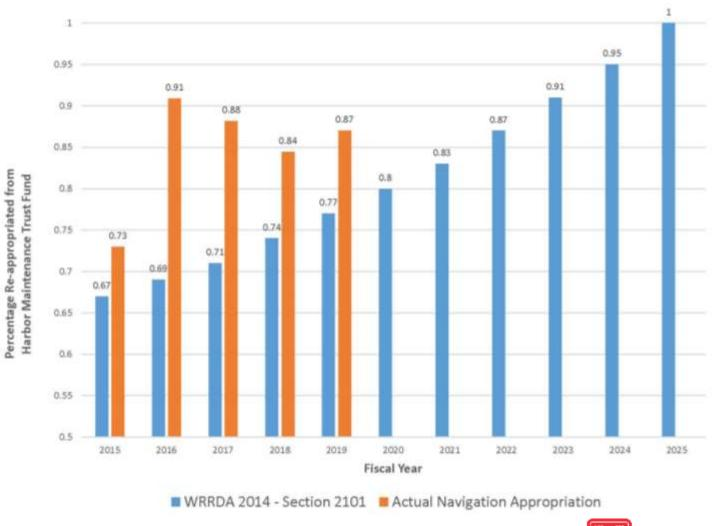
■ Total Navigation: \$258,120,000

Contract Type	Amount	Un-awardable	2 Bidders	Single Bidder
Dredging:	15	6	4	2
Placement Area:	7	O	3	I
Marine Construction	n: 3	0	O	I





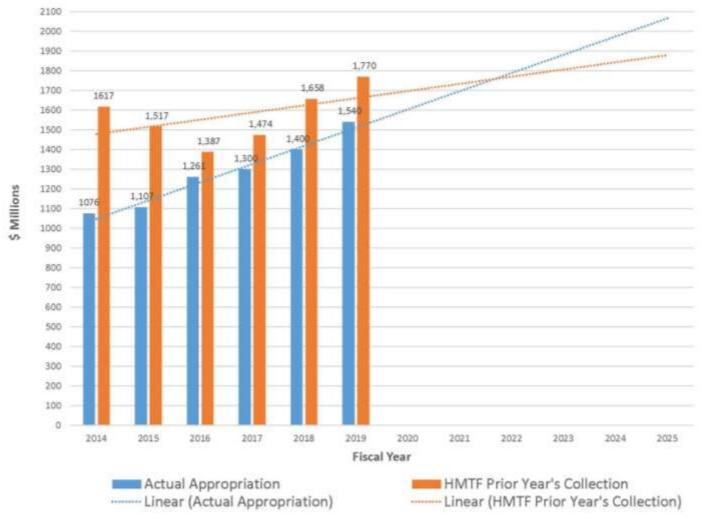
WRRDA 2014 – SECTION 2101







ACTUAL NAVIGATION APPROPRIATIONS AND HMTF PRIOR YEAR COLLECTIONS







Contractors Response to Funding Trends

1.	Ellis Island	GLDD	14,800 CY	2017
2.	Glenn Edwards	Manson Construction	13,800 CY	2006
3.	Stuyvesant	DUTRA Group	11,140 CY	1982
4.	Magdalen	Weeks Marine	8,550 CY	2018
5.	Wheeler	USACE	8,000 CY	1981
6.	Colum Liberty Island	GLDD	6,540 CY	2001
7.	Terrapin Island	GLDD	6,400 CY	1981
8.	Essayons	USACE	6,000 CY	1983
9.	Bayport	Manson Construction	5,000 CY	1999
10.	Columbia	Dutra Group	4,425 CY	1944
11.	Newport	Manson Construction	4,000 CY	1982
12.	BE Lindholm	Weeks Marine	4,000 CY	1985
13.	RN Weeks	Weeks Marine	4,000 CY	1987
14.	Padre Island	GLDD	3,600 CY	1981
15.	Dodge Island	GLDD	3,600 CY	1980
16.	McFarland	USACE	3,140 CY	1967
17.	Westport	Manson Construction	1,500 CY	1980
18.	Atchafalaya	Cashman	1,300 CY	1980
19.	Yaquina	USACE	1,042 CY	1981

Contractors Response to Funding Trends

HOPPER DREDGES

CUTTER DREDGES

CLAMSHELL DREDGES





IN DESIGN PHASE

MANSON GLENN EDWARDS II 13,000 CYS

CASHMAN TWO 6,000 CYS DREDGES







MARINEX WADMALA 16,000 HP CUTTER





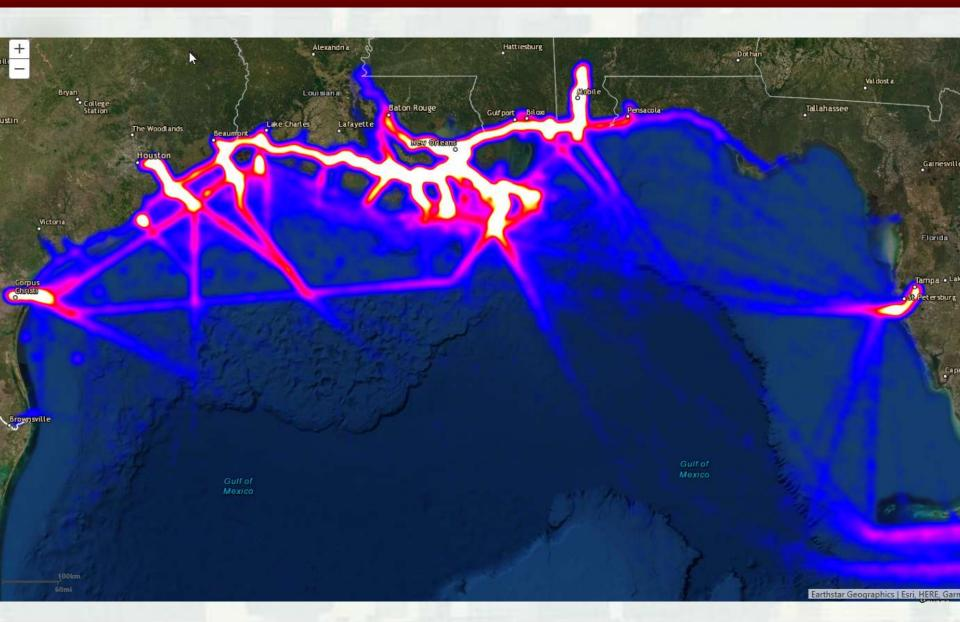


BUILDING STRONG®

NORFOLK DREDGING 30" OCEAN CLASS CUTTER

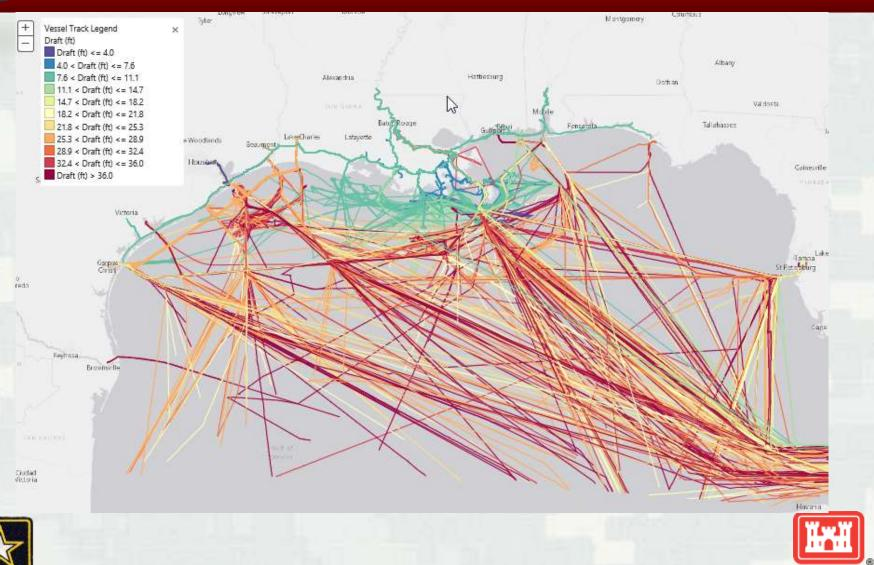


Navigation Traffic – Heat Map



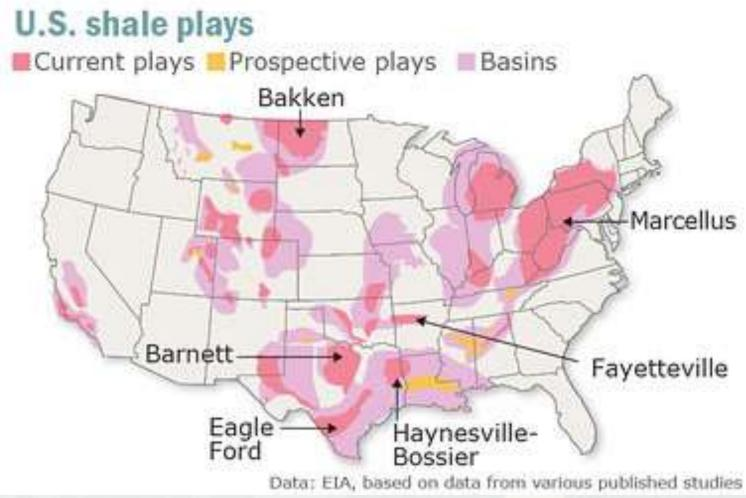


Cargo Tanker Traffic – By draft





U.S PROJECTING TO RAMP-UP EXPORTS





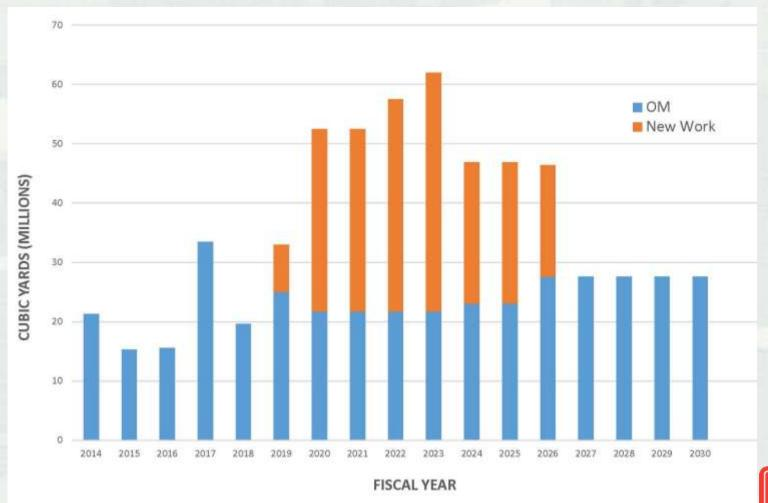


EAGLE FORD FORMATION 2015






O&M and New Work Projected Dredging Quantities – 2020 thru 2030 GALVESTON DISTRICT







HURRICANE HARVEY





BUILDING STRONG_®



SWG FEDERAL NAVIGATION PROJECTS - DRAFT RESTRICTIONS AS OF 10/25/2019 LOUISIANA **Houston Ship Channel** Barbours Brady Island to Turning Basin SNWW - Taylors Bayou Terminal Cut Bayport Ship Channel PROJECT TEXASGALVESTON HARBOR AND CHANNEL Gaiveston Inner Harbor * HOUSTON SHIP CHANNEL SABINE NECHES WATERWAY GULF INTRACOASTAL WATERWAY (TRIBUTARIES) Mouth of Colorado River BRAZOS ISLAND HARBOR (BROWNSVILLE SHIP CHANNEL) Date Restriction Restricted Project Impact Path Forward Depth Depth Issued GALVESTON HARBOR & CHANNEL Restriction impacting deep-draft weekls calling Archer Funding available to relieve restriction. Restriction Galveston Inner Harbor 46 9/9/2019 Duniel Micland (ADM) and Texas International Terminal anticipated to be relieved in late-November 2019. (TIT) facilities. HOUSTON SHIP CHANNEL Restriction impacting all deep-draft weeks calling Funding available to relieve restriction. Restriction 467 5/21/2019 Satiours Terminal Cut facilities in Barours Terminal Cit. anticipated to be relieved in December 2019. Funding available to relieve restriction. Restriction Restriction impacting all deep-draft vessels calling 420 8/12/2019 Bayport Ship Channell 487 enticipated to be incrementally relieved over the next 2 facilities in Baygort Ship Channel 3 months Restriction impacting only vessels calling facilities at Funding available to relieve restriction. Restriction Protect has been Houston Ship Channel - Brady Island to 32.5 37 restricted to various, the upper reach of the Houston Ship Channel, PHA City, anticipated to be incrementally releved over the next 4-Turning Basin depths for 3+ years. Drocks. 6 months SABINE-NECHES WATERWAY Restriction impacting only vessels calling MOTIVA Funding available to relieve restriction. Restriction Taylor Bayou - East Turning Basin 40 May-10 facility anticipated to be relieved in late-November 2019. BRAZOS ISLAND HARBOR (Brownsville Ship Channel) Channel to Port Mansfield Restriction irrapcting all vessels calling facilities at Funding available to relieve restriction. Restriction July Charmel 42 7/29/2019 anticipoeted to be referred in late-December 2019. **GULF INTRACOASTAL WATERWAY (TRIBUTARIES)**

Mouth of Colorado River

Channel to Port Mansfield

Brazos Island Harbor (Jetty Channel)

Project hex been

restricted for 8+

years.

Project has been

restricted for 8+

years.

Only recreational fishing vessels have been utilizing this

Only recreational fishing vessels have been utilizing this

project to access Gulf of Mexico.

project to access Gulf of Mexico.

Funding recently received to relieve restriction.

Funding recently received to relieve matriction.

December 2019.

Maintenance dredging contract schedules for award in

Maintenance dredging contract acheduled for award in

Contractors Response to Funding Trends

HOPPER DREDGES

CUTTER DREDGES

CLAMSHELL DREDGES





IN DESIGN PHASE

MANSON GLENN EDWARDS II 13,000 CYS

CASHMAN TWO 6,000 CYS DREDGES







MARINEX WADMALA 16,000 HP CUTTER







BUILDING STRONG®

NORFOLK DREDGING 30" OCEAN CLASS CUTTER





ON FACEBOOK

www.facebook.com/GalvestonDistrict



ON TWITTER

www.twitter.com/USACEgalveston



ON YOUTUBE

www.YouTube.com/Galveston
District



ON DVIDS

www.dvidshub.net/units/USACE-GD



ONLINE

www.swg.usace.army.mil

