Beneficial Reuse of Dredged Sediment in San Francisco Bay: Program and Practice

Amy Hutzel San Francisco Bay Restoration Authority @adifornia State Coastal Conservancy

Brenda Goeden San Francisco Bay Conservation and Development Commission

San Francisco Bay: a highly urbanized estuary

- 90% Loss of Wetlands
 resulting in deeply
 subsided baylands
 rimming the Bay
- **19th Largest Economy** in the world
- 17 federal channels, 5
 ports, 7 oil terminals, and
 ~100 ma
 recreatio



Severe Mounding at the Alcatraz Disposal Site – Early 1980s

Alcatraz Island

Present-day bay floor near Alcatraz disposal site Outline of Alcatraz disposal site

Reference mesh of 100 yd (91 m) squares

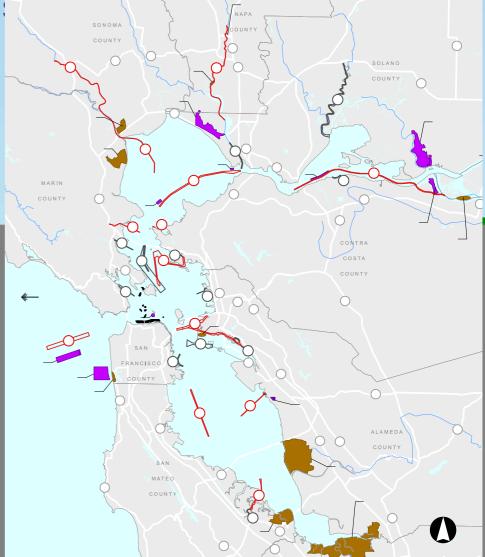
EUSGS

Vertical exaggeration: water 10x island 2x

LTMS Program Goals

- Maintain in an environmentally & economically sound manner channels necessary for safe navigation & eliminate unnecessary dredging
- Conduct disposal in the most environmentally
- Maximize reuse of dredged material
- Establish cooperative permitting framework

> 25 million cubic yards used!



Restored Hamilton Airfi Sonoma Baylands








Llackhoe digs out a lever at the old Hamilton Field in Nevato, opening up a channel for water to fi fer Issee. Proto: Nachael Short, The Chrosole

Montezuma Wetlands



Dredged Sediment Offloader

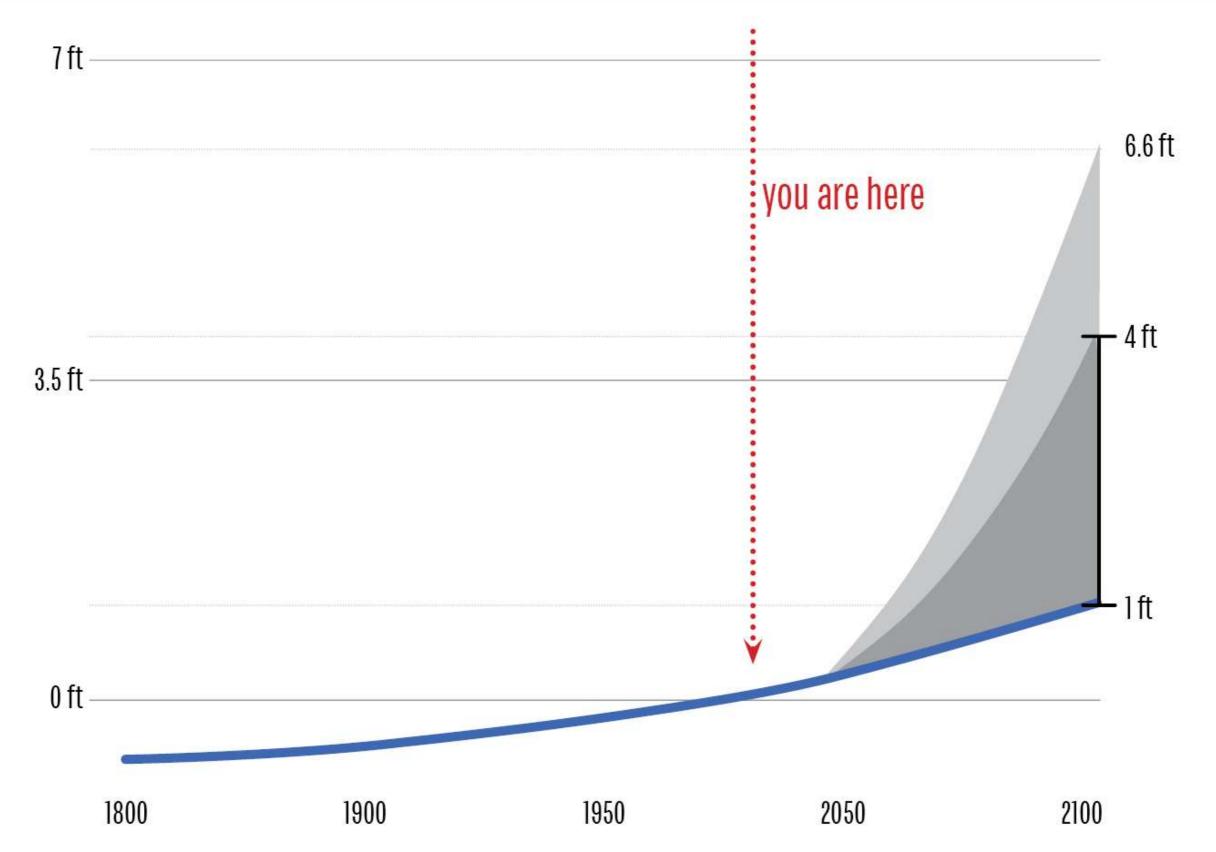


Bel Marin Keys Expansion

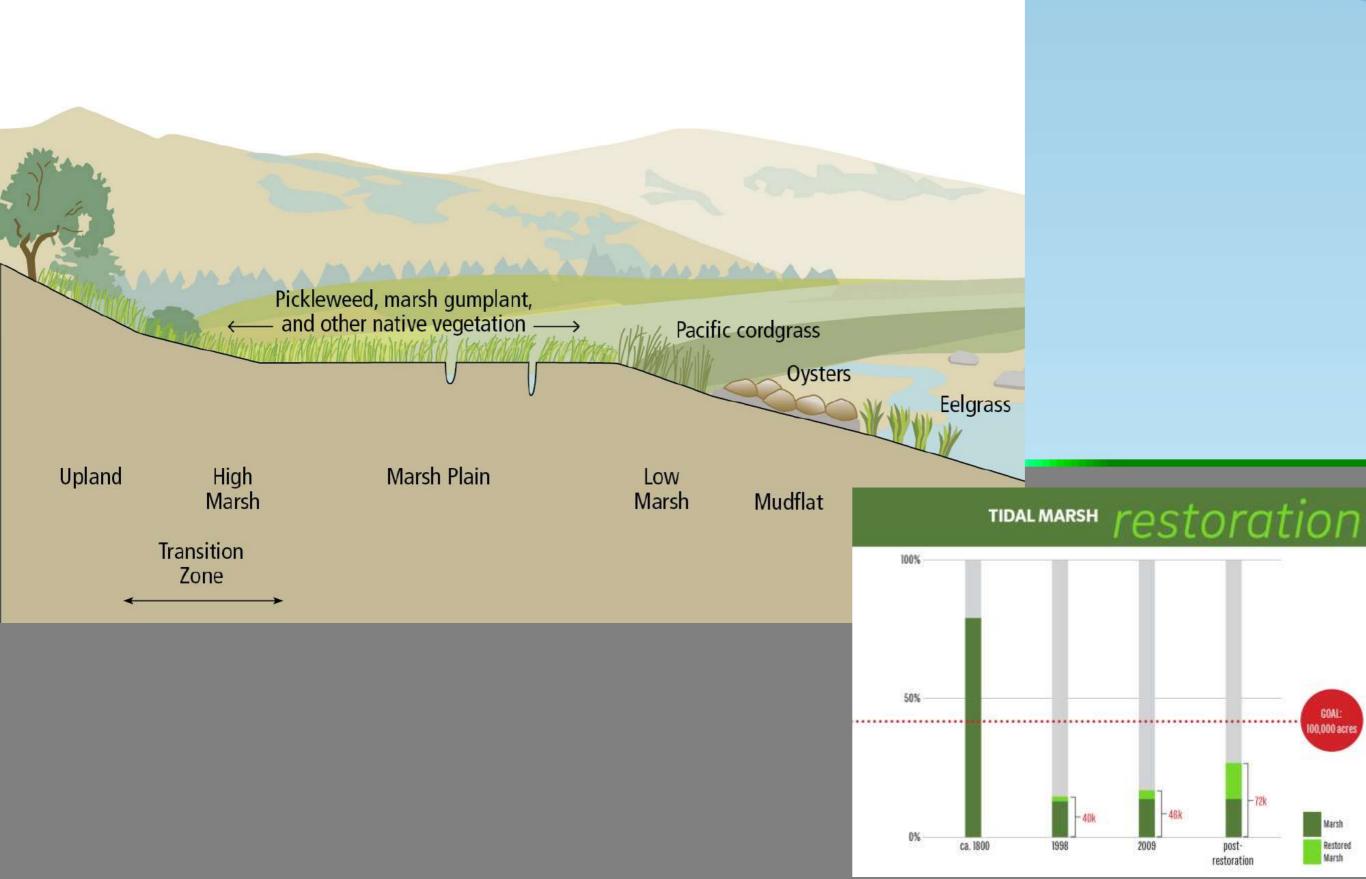




GLOBAL SEA LEVEL Change Courtesy 3rd National Climate Assessment, 2014



Restore complete systems





Conservancy Beneficial Use Pilot Program Rnapasal

- Four deep water navigation channels that can provide 1.5 to 2.5 million cubic yards annually of valuable sediment necessary for the foundation for wetland protection, restoration and creation of four available restoration sites.
- Two restoration sites that are fully permitted and operational and receiving dredged sediment now.
- Two more restoration sites that will come on-line in the next two to three years.
- Strategic Aquatic Placement of Dredged Sediment Pilot.

	Authorized or Regulatory Depth (feet below MLLW) ¹	Historic Dredge Type	Typical Dredging Cycle (years)	Planning Volume per Episode (cy)	Federal Standard Site ²
Oakland Inner and Outer Harbor	50	Clamshell Bucket	Annual	350,000 – 700,000	Ocean
Richmond Inner Harbor Outer Harbor	41 authorized 38 maintained	Clamshell Bucket	Annual	350,000 – 400,000	Ocean
	45	Hydraulic Hopper/ Clamshell Bucket	Annual	150,000 – 250,000	In-Bay Alcatraz
				1500	
Redwood City Harbor	30	Clamshell Bucket (Harbor Channels)	1-2	300,000 – 600,000	In-Bay Alcatraz

Project	Volume Needed	Acres Restored
Cullinan Ranch	2.0 mcy	1,575
Montezuma (Phase 2)	4.5 mcy	1,880 (502 in Phase 2)
Bel Marin Keys	9.1 mcy	1,576
Eden Landing	7.2 mcy	2,300
Total	22.8 mcy	7,331 acres

MEANS PROCESSES NOT JUST RESTORING PROCESSES PLACES

COURTESY PETER BAYE



Next Steps


- Pilot Project scope decisions by Corps HQ.
- Cost-share agreement.
- Federal and Non-Federal funding for pilot projects.
- Pilot to the pilot at Redwood City Harbor.

Assembly Member Mullin

- Provides State funding for the incremental cost of beneficial reuse of sediment from a federal navigation channel
- o 3 years to commit funds, 5 years to implement
- Identifies Redwood City
 - Challenging location and sediment
- Conservancy and USACE agree with Model MOU
- Study offloader feasiblity

Measure AA: San Francisco Bay Clean Water, Pollution Prevention and Habitat Restoration Program

- \$12/year parcel tax will generate
 \$500 million over 20 years for
 restoration around SF Bay.
- Passed with over 70% support in the 9-county Bay Area.
- Complete restoration is estimated to cost \$2 billion. Measure AA funds will leverage state and federal funds.



SF Bay Restoration Authority Act Eligibility

The Restoration Authority can fund:

- Habitat projects that will restore, protect, or enhance tidal wetlands, management ponds, or natural habitats on the shoreline.
- Flood management features that are part of a habitat project.
- Public access or recreational amenities that are part of a habitat project.



Photo: National Geographic



Geographic Distribution of \$

North Bay	Sonoma, Marin, Napa & Solano	9%
East Bay	Contra Costa & Alameda	18%
West Bay	San Francisco & San Mateo	11%
South Bay	Santa Clara	12%
Baywide	All 9 Counties	50%

based on 2010 population

Projects Authority Has Funded or Staff Has Recommended

Map of Round One Grant Recommendations



Measure AA Grant Round 2: Projects Recommended for Funding

1 Project: Deer Island Basin Tidal Wetlands Restoration project Grantee: Marin County Flood Control District Amount: \$630,000

2. Project: Restoring Wetland-Upland Transition Zone Habitat in the North Bay with STRAW Grantee: Point Blue Conservation Science Amount: \$2,661,264

3. Project: Sonoma Creek Baylands Strategy Grantee: Sonoma Land Trust Amount: \$150,000

4. Project: Montezuma Wetlands Restoration Project, Phase 1 Grantee: Montezuma Wetlands LLC (MWLLC) Amount: \$1,610,000

5. Project: Encinal Dune Restoration and Public Access Grantee: East Bay Regional Park District Amount: \$450,000

6. Project: 900 Innes Remediation Grantee: City/County of San Francisco, Recreation and Park Department Amount: \$4,998,600 NOTE: This will be presented later in the year

7. Project: San Leandro Treatment Wetland for Pollution Reduction, Habitat Enhancement, and Shoreline Resiliency Grantee: City of San Leandro Amount: \$539,000

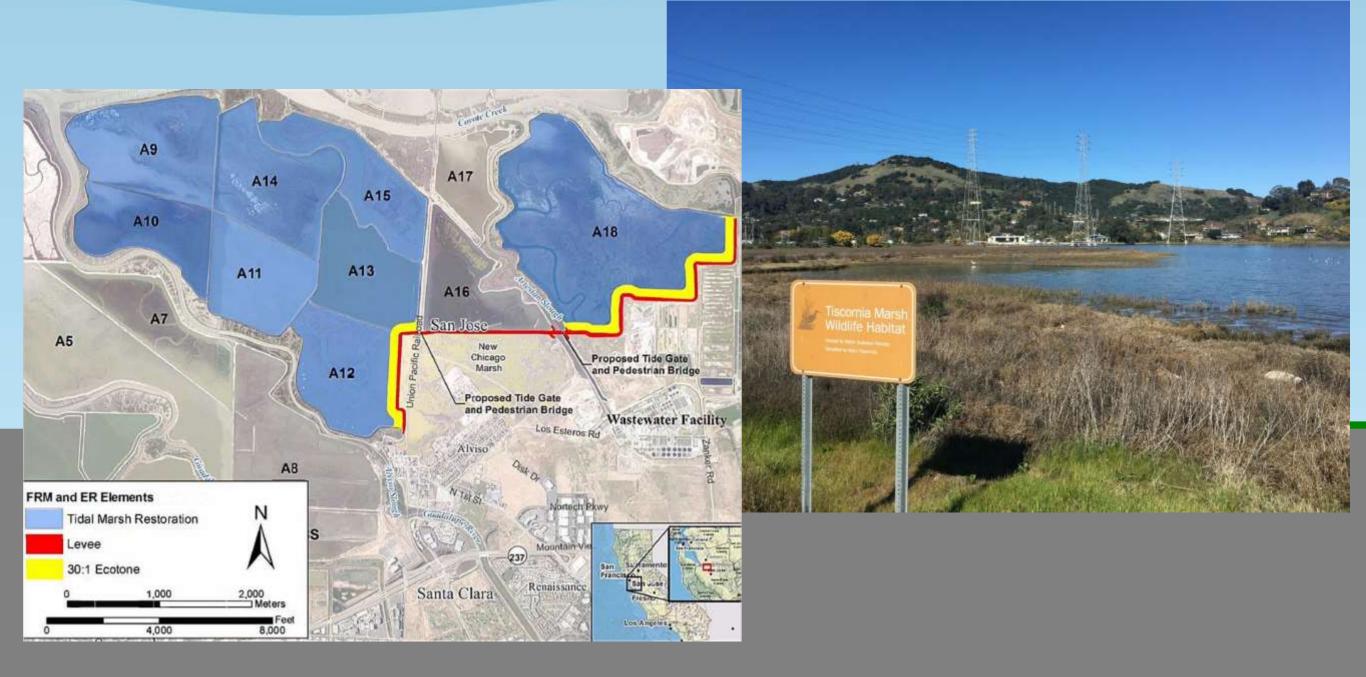


8 Project: South San Francisco Bay Shoreline Project Grantee: Santa Clara Valley Water District Amount: \$4,439,406

9 Project: South Bay Salt Ponds Restoration Project. Phase 2 Grantee: Ducks Unlimited. Inc Amount: \$7,421,730

Lower Walnut Creek Restoration Project **Tiscomia Marsh Restoration** and Sea Level Rise Adaptation Project Heron's Head Park Shoreline Resilience Project Coyote Hills **Restoration** and Public Access Project South San Francisco **Bay Shoreline Project**

Example of Type of Project Authority Has Funded:



Questions?

