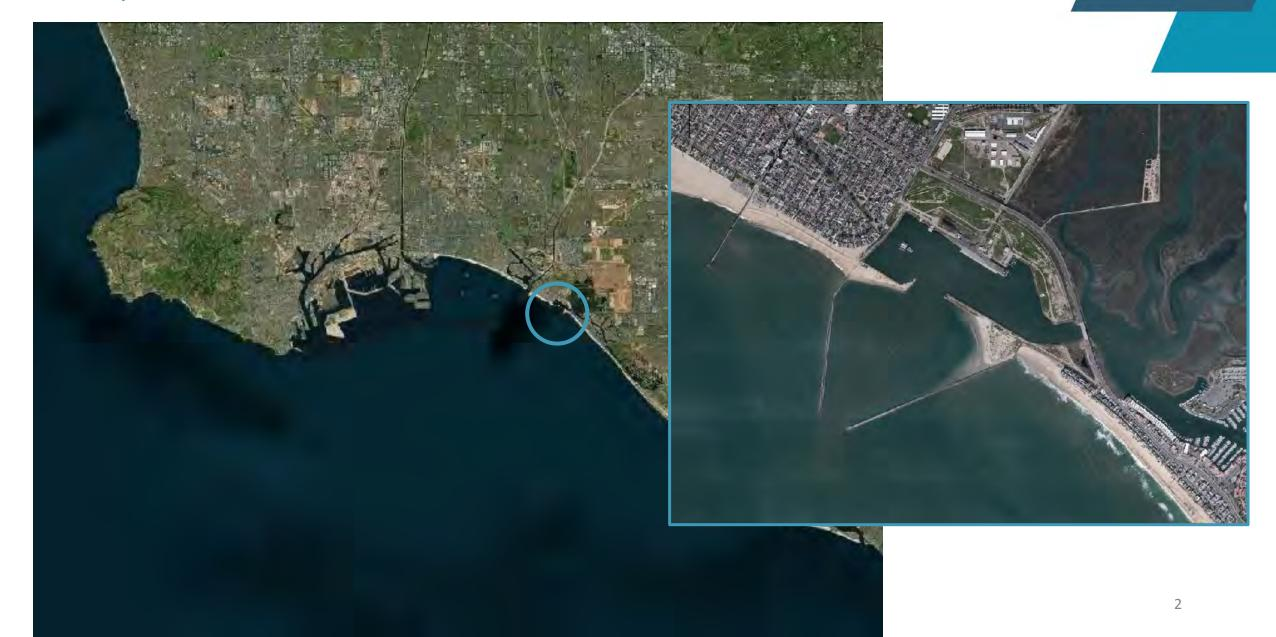


NAVWPNSTA SEAL BEACH

P-224 Causeway, Boat Channel, & Turning Basin; P-226 Ammunition Pier

Project Location



Project History



- Commissioned 1944 during WWII
- Existing pier constructed to accept 1940's era vessels
- No longer able to support operational mission readiness
- Original construction did not anticipate residential land development within explosive arc

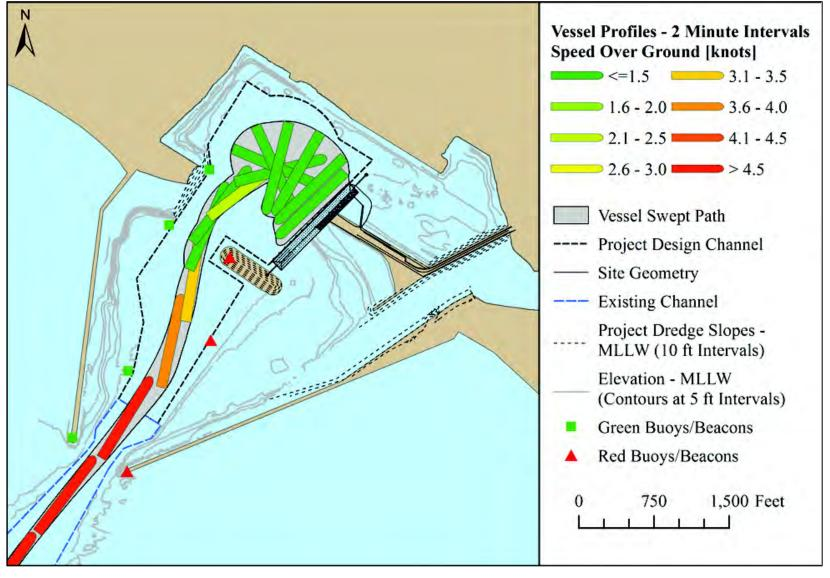
Original Traffic – Public Boaters



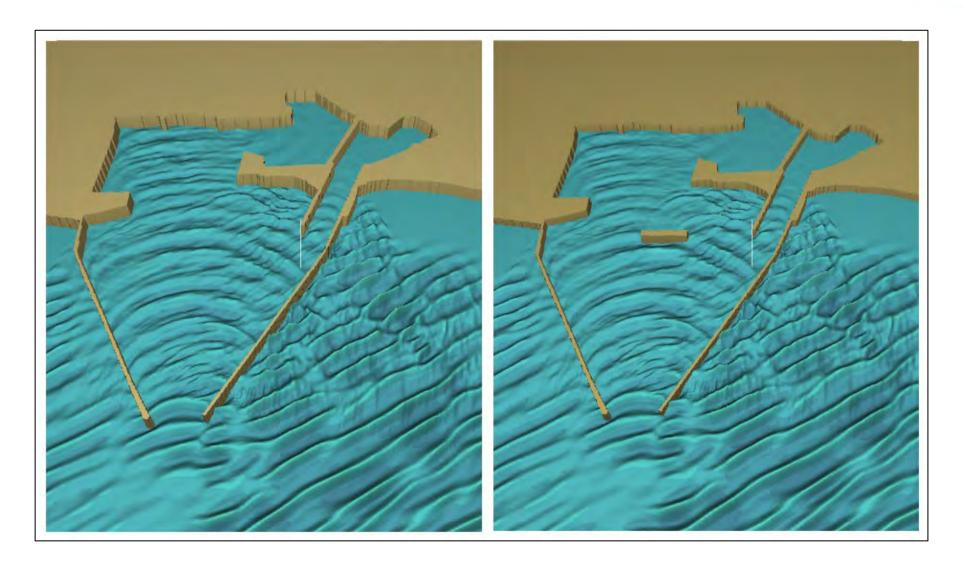
Original Traffic – Naval Vessels




Navigation Simulation




Anaheim Bay Wave Patterns



Beach Loss



Habitat Gain

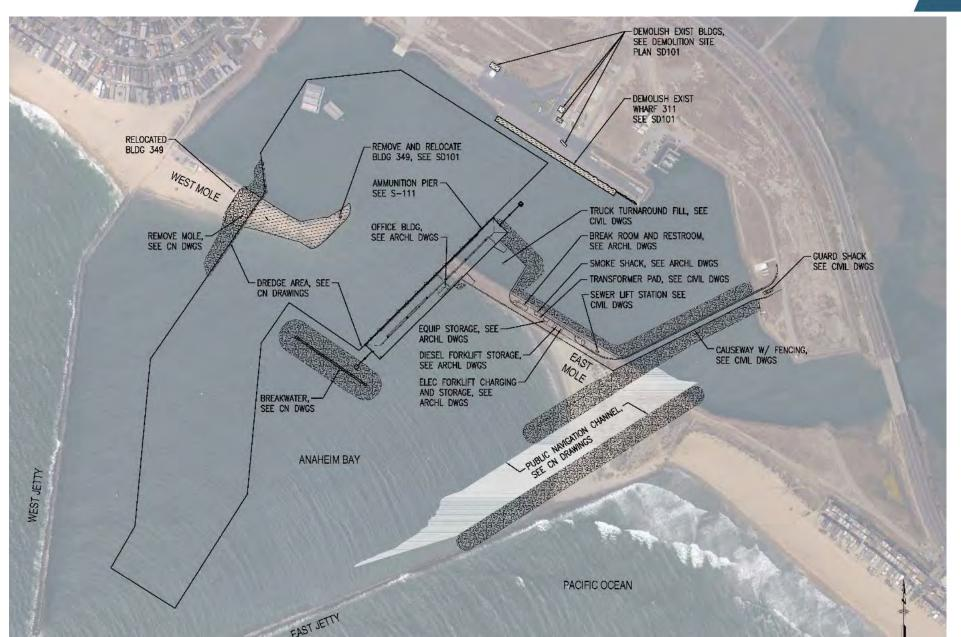


Project Elements

- Dredging
- Beneficial Use of Dredged Material
- Ship Navigation,Berthing, and Mooring
- Coastal Structures
- Buildings, Utilities, and Electrical
- Small Craft Navigation
- Wave Modeling
- Ecosystem Restoration
- Estuarine Water Quality and Circulation




Project Elements



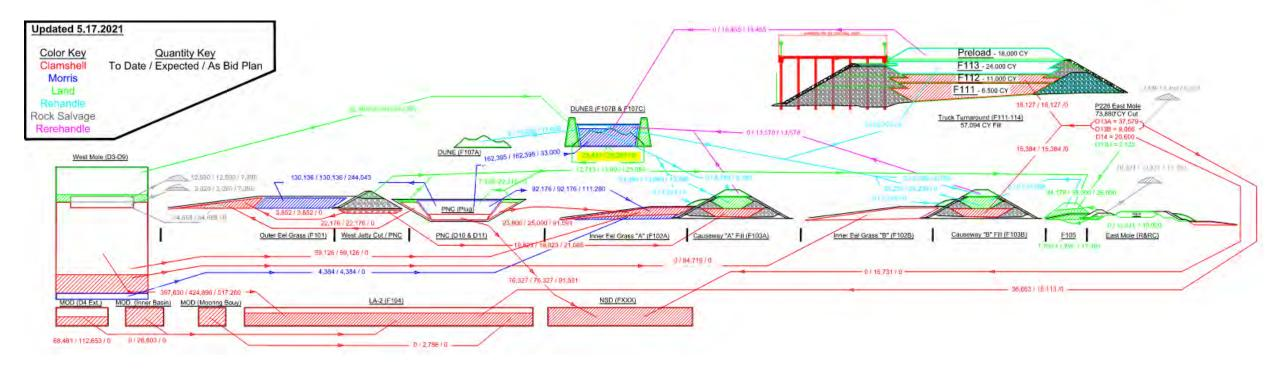
Dredging

- 1.33M CY distributed over 19 dredge areas
- 12 placement areas
 - 4 final placement areas
 - 8 interim placement areas
- Clamshell: -39 ft MLLW + 2 ft OVD
- Hydraulic: -20 ft MLLW + 1 ft OVD
- Material Character:
 - Medium fine sand/silty sand
 - Increased quantity of salvage rock
 - Increased quantity of concrete debris



Material Management Plan






Project Elements



Causeway & PNC



Causeway & PNC



Completed Causeway & PNC



Additional Work



Grading at Causeway




Truck Turnaround Fill

Additional Work



Buoy Removal



Railroad Tracks for Removal

Future Ammunition Pier





Kristen Ewert Coastal Engineer/Scientist kewert@moffattnichol.com

Thank you!

