Dredging Quality Management



Jesse Hall

WEDA Gulf Coast Chapter

Annual Conference

November 14, 2019







Presentation Outline

- DQM Overview
- Past Year's Achievements
- Current/Future Developments





What is DQM?

- Grew out of ERDC Silent Inspector Program 2006
- Initially implemented on Hoppers & Scows, expanding to Pipeline Dredges (Cutterhead & Dustpan)
- Uses dredge sensor data to remotely monitor dredging activities (Location, Dredge State, Progress, Spec Compliance)
- Tracks historical usage/trends for planning future contracts and monitoring plant utilization nationwide.

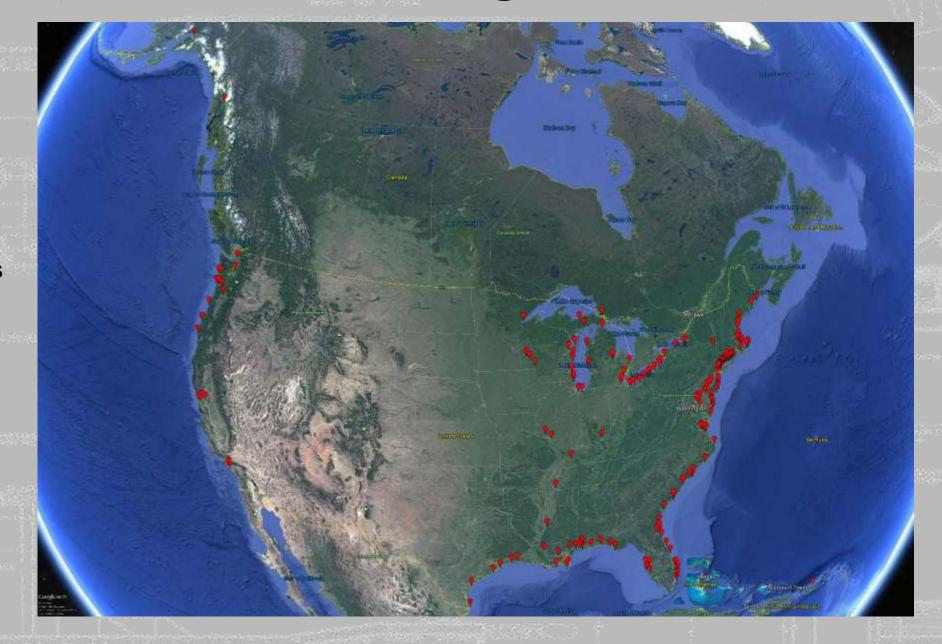




A Nationwide Program

Received data from: 20 Hopper Dredges 231 Scows 23 Pipeline Dredges + 5 Pipelines prepped

>1000 Contracts/Permits
29 USACE Districts







A Nationwide Program

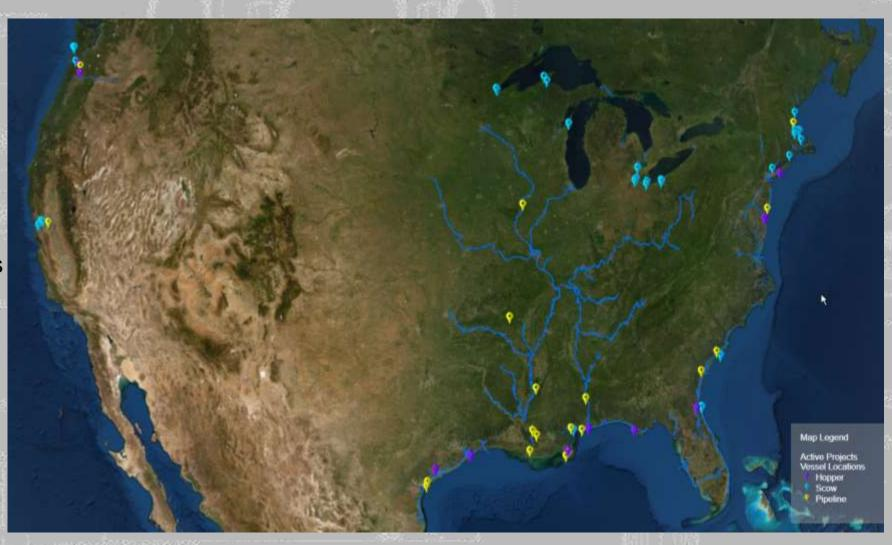
As of 11/08/2019

Active Dredges: 12 Hopper Dredges* 19 Pipeline Dredges 68 Scows

47 Active Contracts/Permits 19 USACE Districts







Hopper Dredge Instrumentation

Vessel Position
Vessel Heading
Vessel Course
Vessel Draft
Hopper Ullage
Draghead Depth
Hull Status
Slurry Velocity
Slurry Density
Pump RPM







Scow Instrumentation

Position
Heading
Course
Draft
Ullage
Hull Status



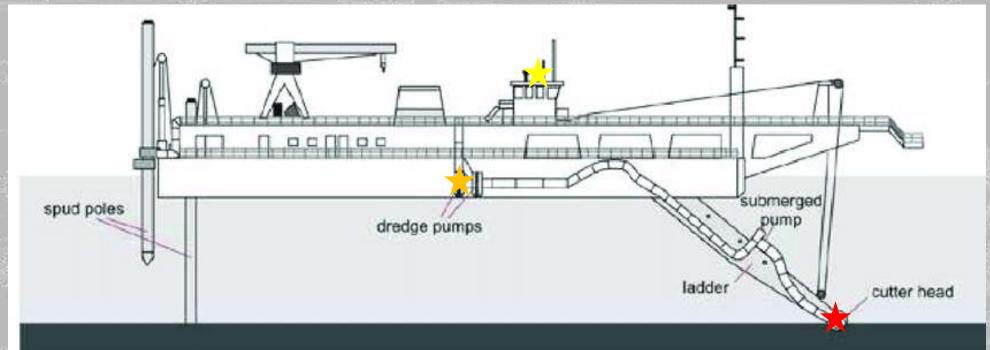






Pipeline Dredge Instrumentation

Vessel Position
Vessel Heading
Suctionhead Depth
Slurry Velocity
Slurry Density
Pump RPM
Vacuum Pressure
Outlet Pressure
Discharge Location









Pipeline Dredge State Data

- Contract Start/End
- Tide/River Stage Data Source
- Pipeline Lengths
- Booster Pump Usage
- Dredge Advance
- Outfall Information (if not instrumented)
- Non-Effective Events





DQM Data Pyramid

Program Management (Headquarters)
Dredging Trends & Plant Utilization Forecasting
Informed Policy Decisions

Planning

Contract/Project Area/Annual Summaries
Use Historical Data for Gov't Estimates
Estimating Future Costs and Dredging Requirements

Administration (Local Districts, EPA, BOEM)

Monitoring Daily Operations & Progress

Load/Daily Data Summaries

Ensure Specification & Environmental Compliance

Data Acquisition & Quality Assurance (DQM Center – Mobile)

Raw Data Acquisition

Data Quality Assurance (Database and Field QA)

Point-by-Point Data Analysis for State Determination





Past Year's Achievements

- New DQM Viewer 3.0
- Rollout of DQM on Pipeline Dredges
- DQM Scow System Provider Meeting
- Specification Revisions
- DQM Team Personnel Changes

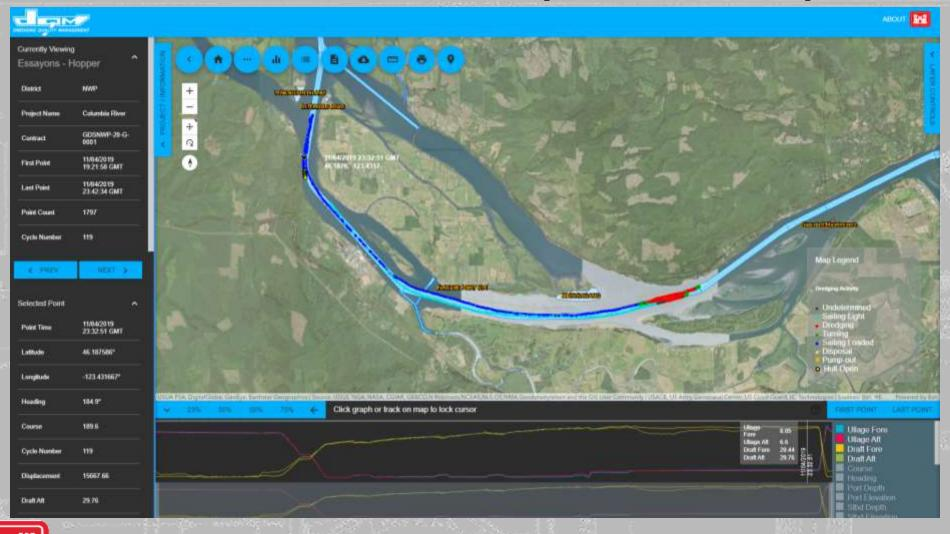




- Old viewer phased out due to deprecated architecture (MS Silverlight)
- Replaced with newer and more robust JavaScript libraries
- Visualize Hopper, Scow & Pipeline dredge data
- Export Data in other formats (PDF reports, CSV files)
- Works best in Google Chrome
- Ongoing Development of New Features and Improvements

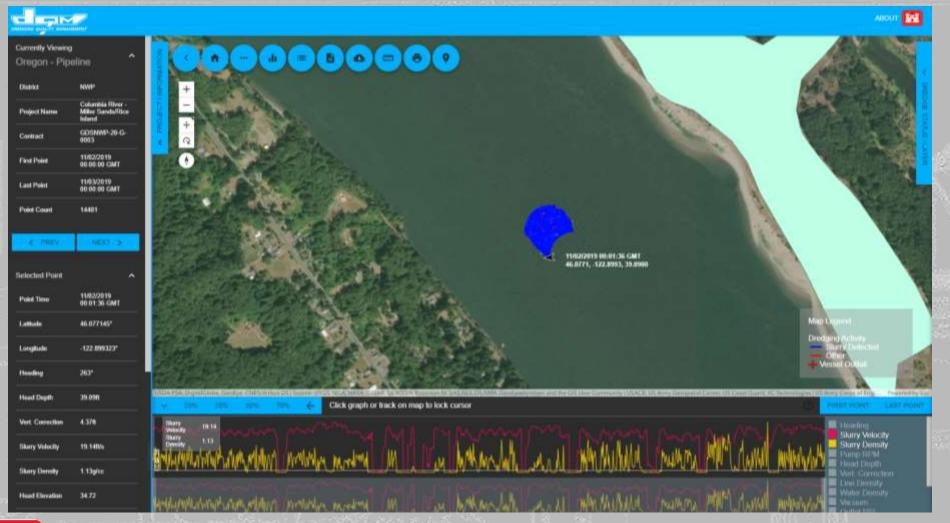












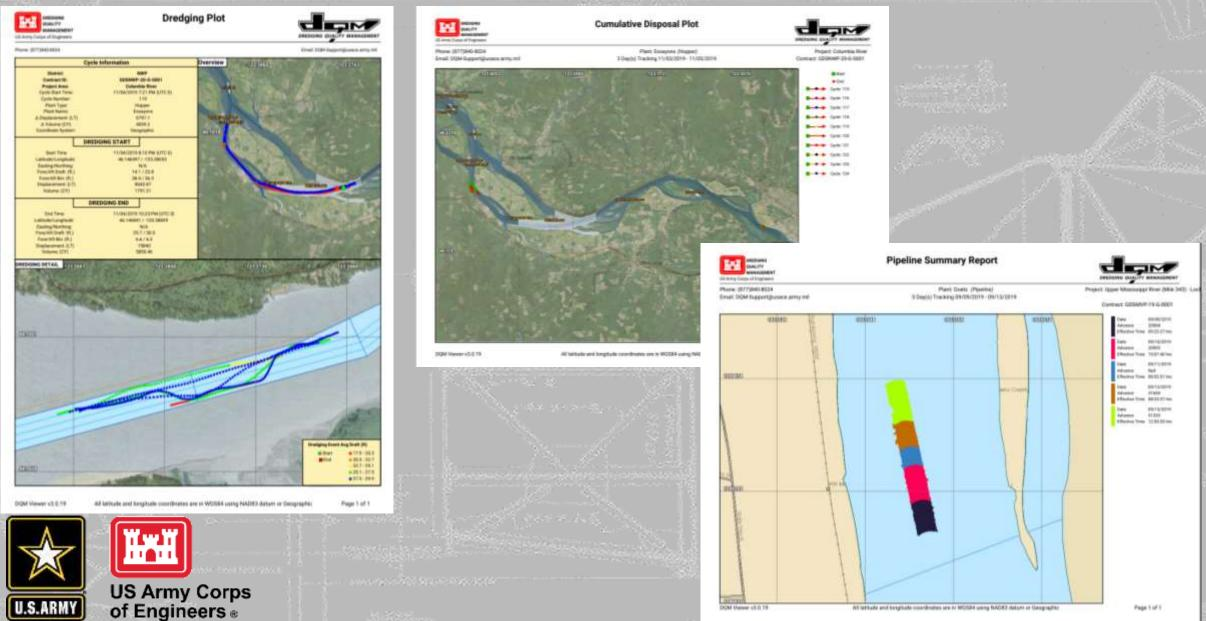












AN initials and tengitude coordinates are in MISSM using NASE2 datum or Geographic

- All Government dredges have been updated to meet current specs.
- Rollout has been variable by district thus far. Mandate is as signifying though USACE Headquarters on Tuesday. November 12, 2049. implemented immediately. DQM monitoring is a requirement on unrestricted (Full and Open
- Competition) pipeline dredging contracts only. Any pipeline dredging contracts classified as

 Required a exempt of the exemption of the exempt htspeccsqm.usace.army.mil/Specifications/Pipeline.aspx.
- Language for Regulatory Permits is still pending, but DQM requirements will be based upon multiple variables (\$\$\$, Total Volume, Is dredge already outfitted?, etc).





Specification Revisions

- Elimination of the Tracking Profile for scows.
- Clarification of ambiguous statements and correction of reported errors.
- Latest Versions are available on the DQM Website
 - https://dqm.usace.army.mil/Specifications/Index.aspx





Current/Future Developments

- Migration to the Cloud
- Pipeline Dredge State Data Entry Tool
- Dredge State Determination Logic Improvements
- Automated Data QA Procedures
- Improved & Automated Data Analysis and Reporting
- Updated DQM Mandate from USACE Headquarters
- Integration with other USACE Databases (RMS, DIS)
- DQM Road Show





