



OVERVIEW OF NEW ORLEANS DISTRICT



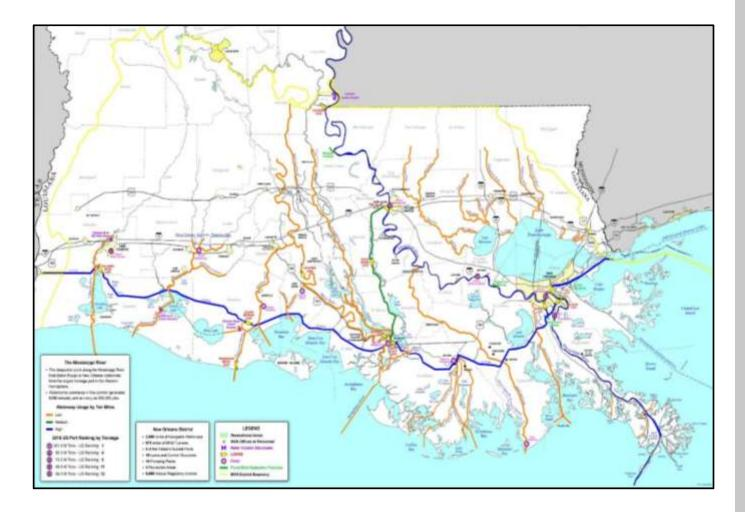
2,800 Miles of Navigable Waterways & 400 Miles of Deep Draft Channels

75 Million Cubic Yards of Dredged Material Removed Annually

18 Navigable Locks & Control Structures

24% of U.S. Tonnage Travels through LA Ports (570+ Million Tons)

5 of the Nation's 15 Busiest Ports







NEW ORLEANS DISTRICT FY 2020 GANTT CHART



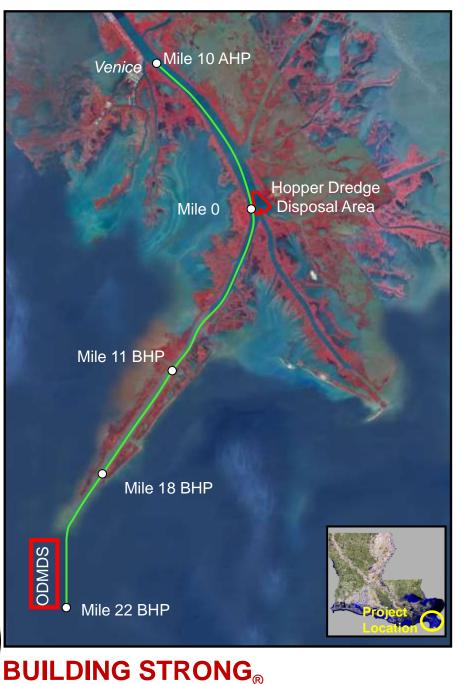
Job	Start time	Duration	Est. Quantity								year 2020				FY 2021	
	2020 02 20	242	0000000	01 Jan	01 Feb	01 Mar	01 Apr	01 May	01 Jun		01 Aug	01 Sep	01 Oct	01 Nov	01 Dec	
FY20 GULF COAST REGIONAL H	2020-02-29	243	900000				Hopper									
MISS RIV HDR 1-20	2020-03-11	81	2500000				Hopper									
MISS RIV SWP CDR 1-20	2020-03-15	107	5000000				I	Pipeline								
MISS RIV HDR 13-19	2020-03-30	92	3000000					Hopper								
MISS RIV HDR 2-20	2020-04-01	75	2500000					Hopper								
MISS RIV HDR 3-20	2020-04-15	76	2500000					Hopper								
NOH CDR 1-20	2020-05-13	74	800000						Pipeline							
ATCHAFALAYA RIVER CY	2020-06-30	122	3000000								Pipe	eline				
TIGER PASS CY	2020-08-16	153	1900000										Pip	eline	Ţ	
CALC MILE 5-17/DEVL'S ELBO	2020-09-21	334	4500000													

Hopper – Large Size – 6,000+ Cy

Pipeline – 24"+







and Taking Care of People!

FY20 GULF COAST REGIONAL Mississippi River - Southwest Pass

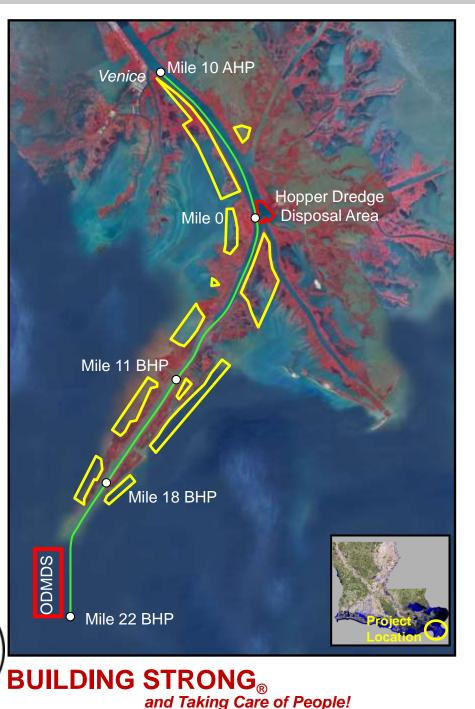


Type of Equipment: Hopper Schedule: March 2020 (3-6 months) Depth: -48.5 ft MLLW Width: 600 ft – 750 ft Quantity: 5 Million Cubic Yards Placement Areas: Hopper Dredge Disposal Area (HDDA) Ocean Disposal Site (ODMDS)

Last Dredged: 2019

Operations Manager: Michelle Kornick 504-862-1842





MISSISSIPPI RIVER Southwest Pass HDR / CDR

Type of Equipment: Hopper / Cutterhead Schedule: Based on River Conditions Depth: -48.5 ft MLLW Width: 600 ft – 750 ft

Quantity: 15.5 Million Cubic Yards

Placement Areas: Open Water, Wetland Development

- Hopper Dredge Disposal Area (HDDA)
- Ocean Disposal Site (ODMDS)
- Beneficial Use

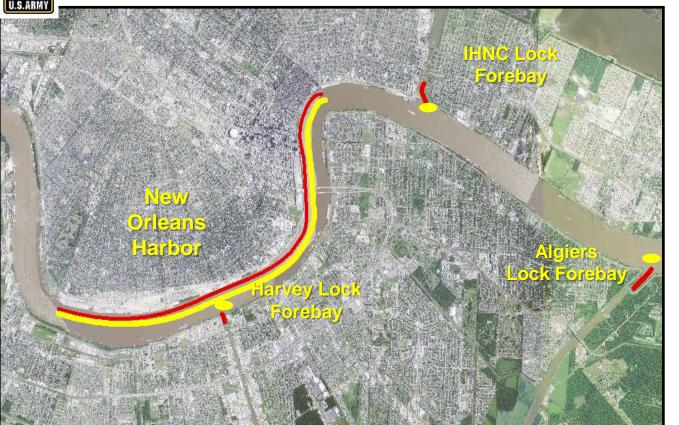
Last Dredged: 2019

Operations Manager: Michelle Kornick 504-862-1842



MISSISSIPPI RIVER, NEW ORLEANS HARBOR #1-2020





and Taking Care of People!



Open Water Placement



Dredging Region



Type of Equipment: Cutterhead

Schedule: Based on River Stage

Depth: Varies by location, -12 ft to -35 ft

Quantity: (Annual Avg) Harbor - 800K cy Locks - 100K cy

Placement Area: Open Water

Last Dredged: 2019

Operations Managers:

Michelle Kornick (N.O. Harbor) 504-862-1842; Vic Landry (GIWW Locks) 504 862-2407

ATCHAFALAYA RIVER, BAYOU CHENE



Dredge Type: Cutterhead Schedule: July - Oct 2020 Dimensions: -20 ft MLG X 400' Quantity: 3 MCY Placement: CDF, Upland & **Beneficial Use (Wetland Development**) Last Dredged: 2010

and Taking Care of People!

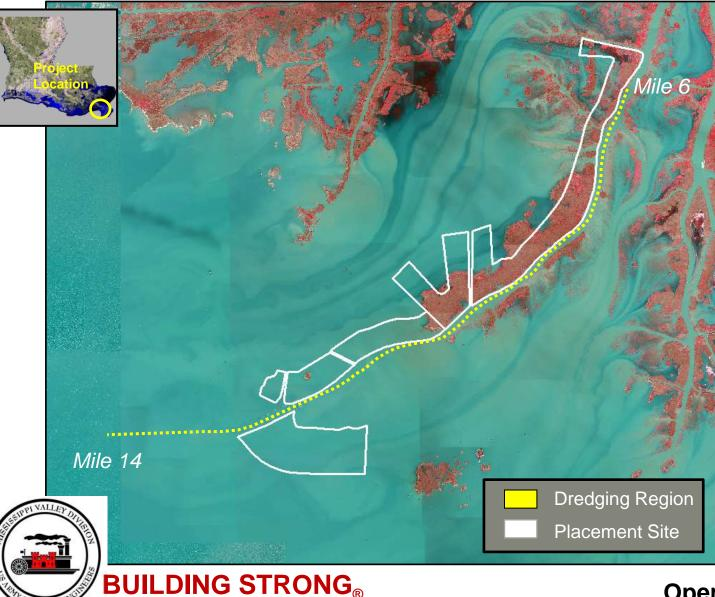
Operations Manager: Tim Connell 504-862-2360





MISSISSIPPI RIVER OUTLET AT VENICE, TIGER PASS





and Taking Care of People!

Dredge type: Cutterhead

Schedule: Aug – Dec 2020

Dimensions: -14 ft MLG X 150 ft

Quantity: 1.9 MCY

Placement: Wetlands Development

Last Dredged: 2012

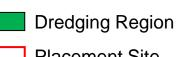
Operations Manager: Ray Newman 504-862-2050

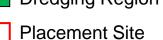


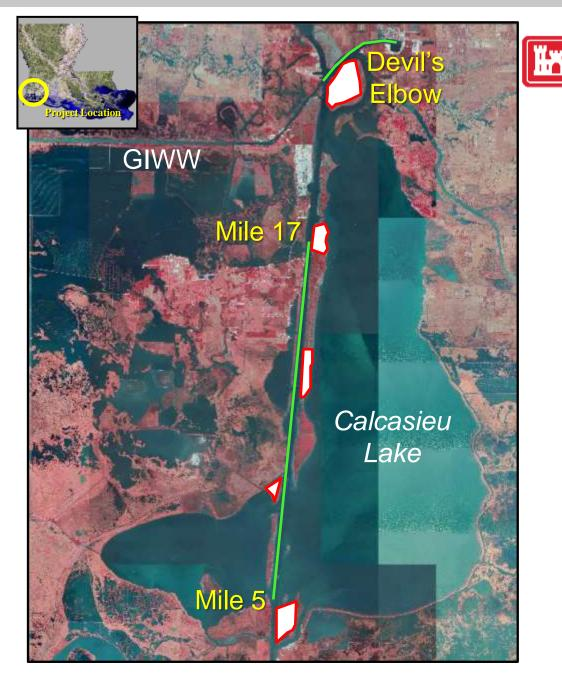
CALCASIEU RIVER Miles 5-17 & Devil's Elbow

Type of Equipment: Cutterhead Schedule: Sep 2020 - Jul 2021 **Dimensions: -**40 ft MLG X 400 ft **Quantity:** 4.5 Million Cubic Yards **Placement Area:** Upland CDFs Last Dredged: 2019









Operations Manager: Tracy Falk 504-862-2971