WEDA GULF COAST CHAPTER MEETING 14 NOVEMBER 2018

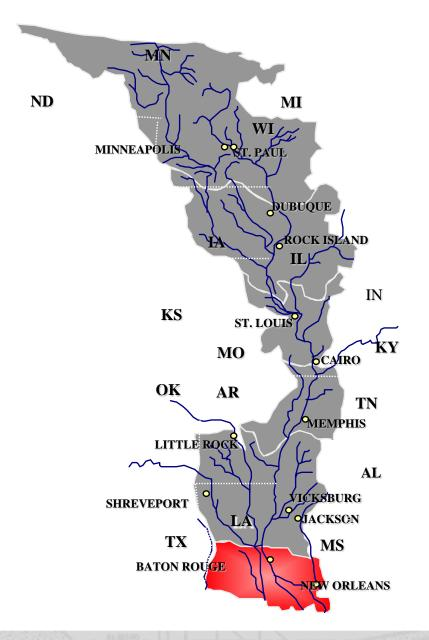
New Orleans District Update Michael F. Park Chief, Operations Division

"The views, opinions and findings contained in this report are those of the authors(s) and should not be construed as an official Department of the Army position, policy or decision, unless so designated by other official documentation."





NEW ORLEANS DISTRICT



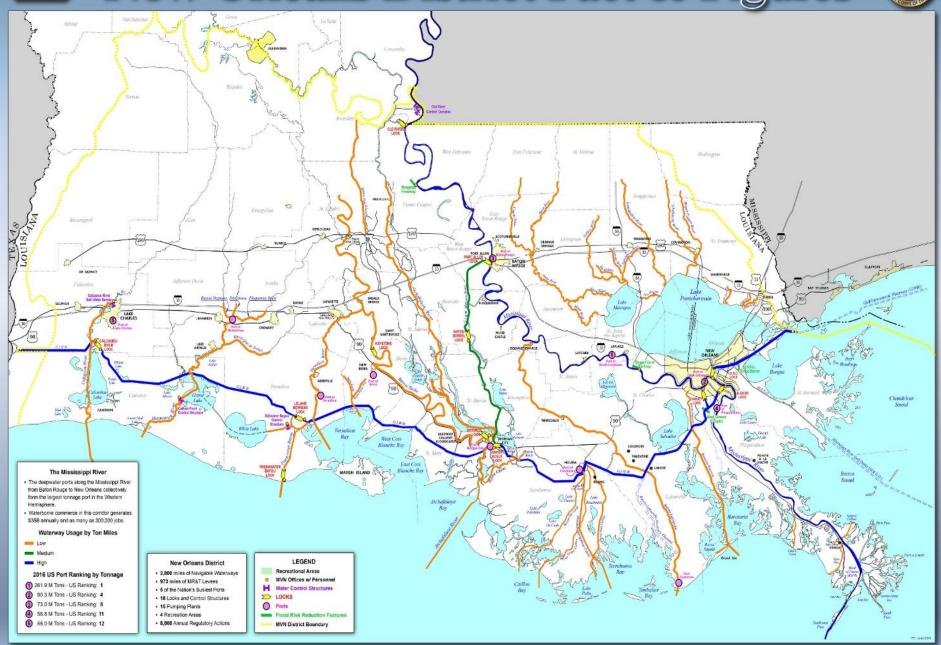
- 2,800 miles of navigable waterway
- 973 miles of MR&T levees
- 325 miles of hurricane risk reduction levees
- 5 of the nation's 15 busiest ports
- 18 locks and control structures
- 15 pumping plants
- 13 recreation areas
- 8,000 annual regulatory actions





New Orleans District Fact & Figures





NEW ORLEANS DISTRICT DREDGING

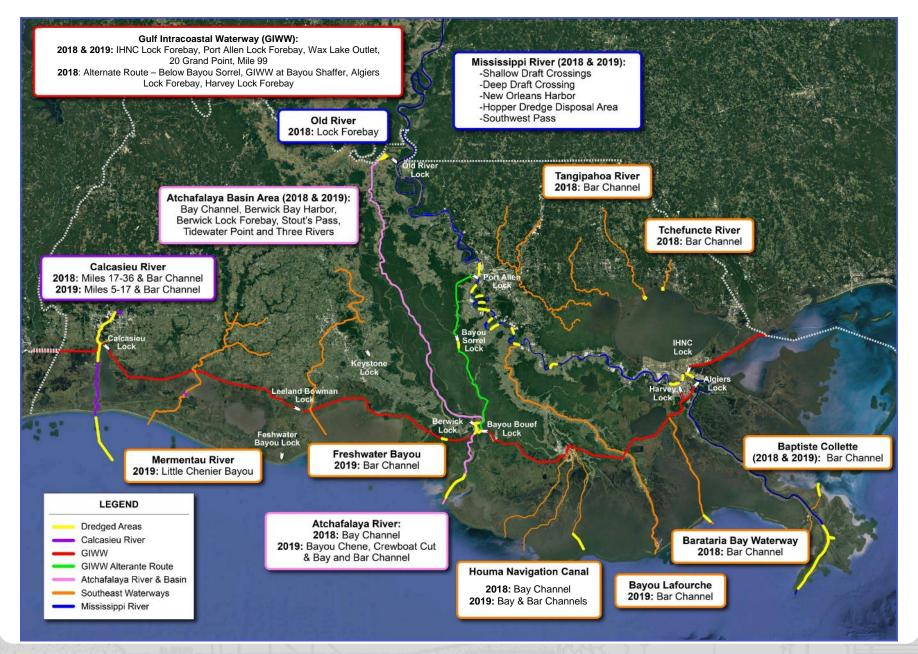
Average Annual Dollars = \$153 M Annual Cubic Yards = 67 M CY Average \$/CY = \$2.28





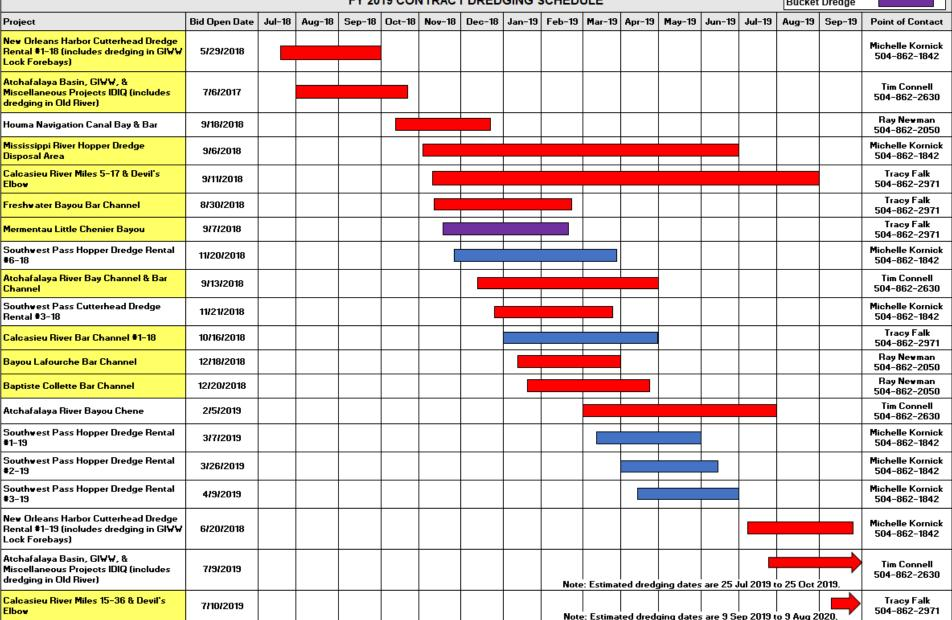


FY2018 / 2019 DREDGING



NEW ORLEANS DISTRICT FY 2018 REMAINING CONTRACT DREDGING SCHEDULE & FY 2019 CONTRACT DREDGING SCHEDULE

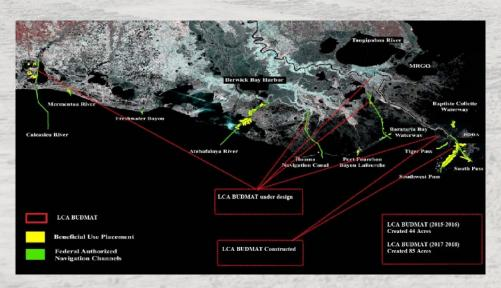
LEGEND
Hopper Dredge
Cutterhead Dredge
Bucket Dredge



Note: The highlighted projects are partially or fully funded with Bipartisan Budget Act of 2018 funds.

BENEFICIAL USE OF DREDGED MATERIAL

- 42,746 acres created since 1976
- Upcoming LCA
 BUDMAT
 Calcasieu/Sabine
 project expected to
 create 400 acres



Design Agreements for additional projects with:

- Plaquemines Parish –Tiger Pass 2
- Jefferson Parish –
 Barataria Waterway
- Port of Lake Charles –
 Calcasieu River/Sabine
 Refuge (Sept 2018)

Letter of commitment:

St Bernard Parish - Mississippi River near

 New Orleans Harbor

"Moving Dirt"

 Will remove 12 M CYS from HDDA and create approximately 1 K acres for marsh restoration and coastal habitat development.

• \$35 M (BBA 2018 Supplemental funds and Work Plan funds)





BENEFICIAL USE OF DREDGED MATERIAL HEAD OF PASSES HOPPER DREDGE DISPOSAL AREA (HDDA) BU PLACEMENT

Total = 3,946 Acres

West Bay

FY 15 HDDA - 370 Acres

FY 15 LCA BUDMAT - 80 Acres

FY 17 LCA BUDMAT – 226 Acres

Delta NWR

FY 98 – 197 Acres

FY 04 - 274 Acres

FY 07 - 340 Acres

FY 08 - 388 Acres

FY 10 - 466 Acres

FY 11 - 70 Acres

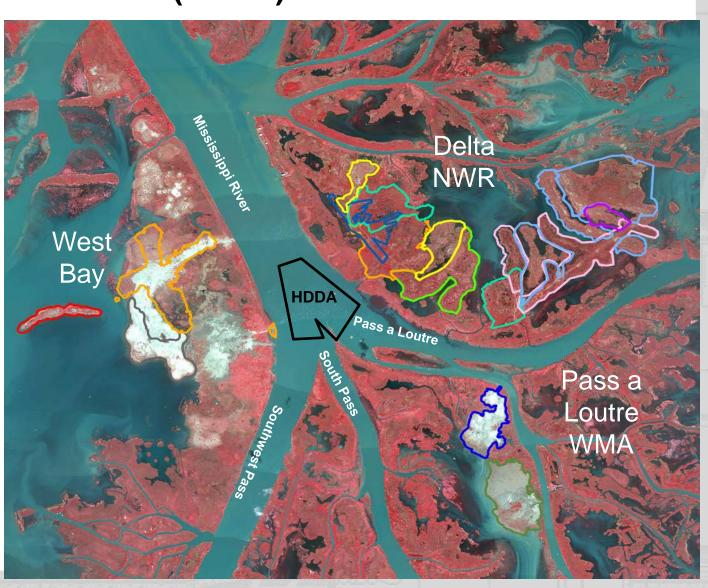
FY 13 – 851 Acres

FY 15 – 221 Acres

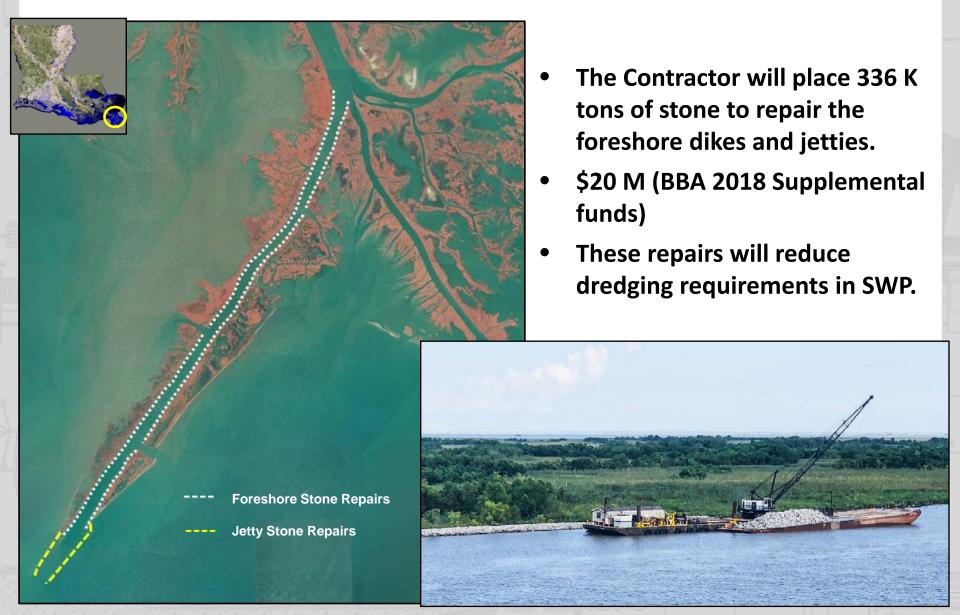
Pass a Loutre WMA

FY 17 N SAWDUST BEND - 178 Acres

FY 18 S SAWDUST BEND –285 Acres



ON-GOING MISSISSIPPI RIVER SOUTHWEST PASS FORESHORE DIKE AND JETTY REPAIRS



ON-GOING MISSISSIPPI RIVER SOUTHWEST PASS FORESHORE DIKE AND JETTY REPAIRS



ON-GOING CALCASIEU RIVER DREDGE MATERIAL PLACEMENT FACILITY (DMPF) MAINTENANCE "Moving Dirt"



ON-GOING CALCASIEU RIVER DREDGE MATERIAL PLACEMENT FACILITY (DMPF) MAINTENANCE "Moving Dirt"



ON-GOING CALCASIEU RIVER MAINTENANCE DREDGING MI. 5-17 & DEVIL'S ELBOW WORK "Moving Dirt"





QUESTIONS



