# WEDA - GULF COAST CHAPTER: CONFERENCE 2023

## Belynda Kinman Deputy Chief, Operations Division/ Chief, Navigation Branch

#### Date: November, 7th, 2023



MANTENARCE BLANNERD SI



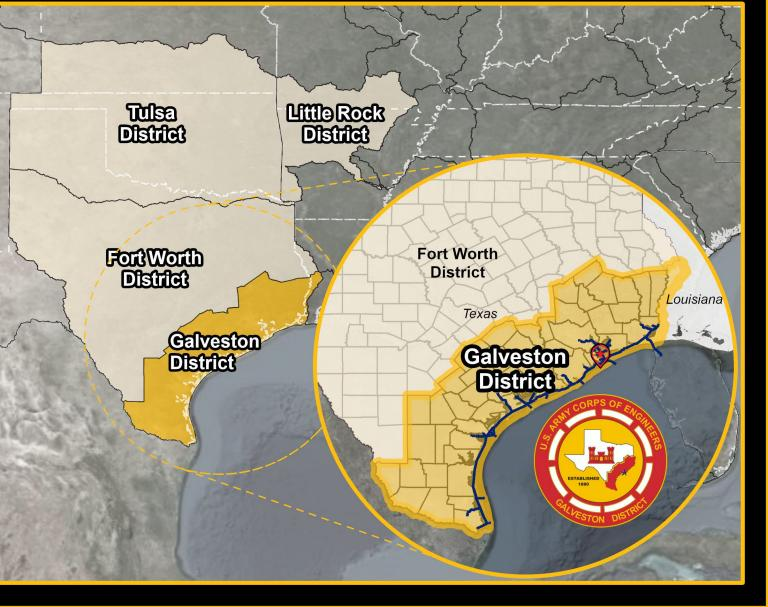


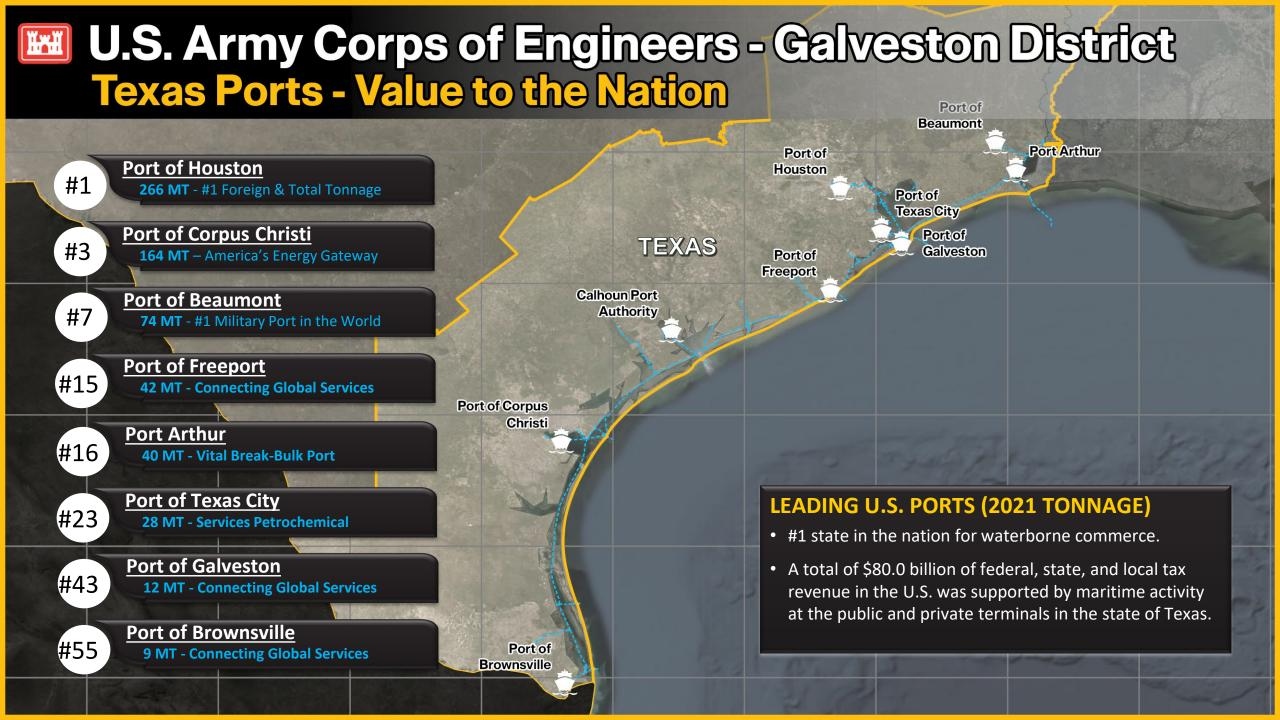






- 6 Deep-draft Navigation
   Complexes
- 1,000+ Miles of Deep-and shallow-draft Channels
- 379-miles of GIWW
- 8 Jetty Systems
- 2 Sets of Nav Structures
- 3 Strategic Ports

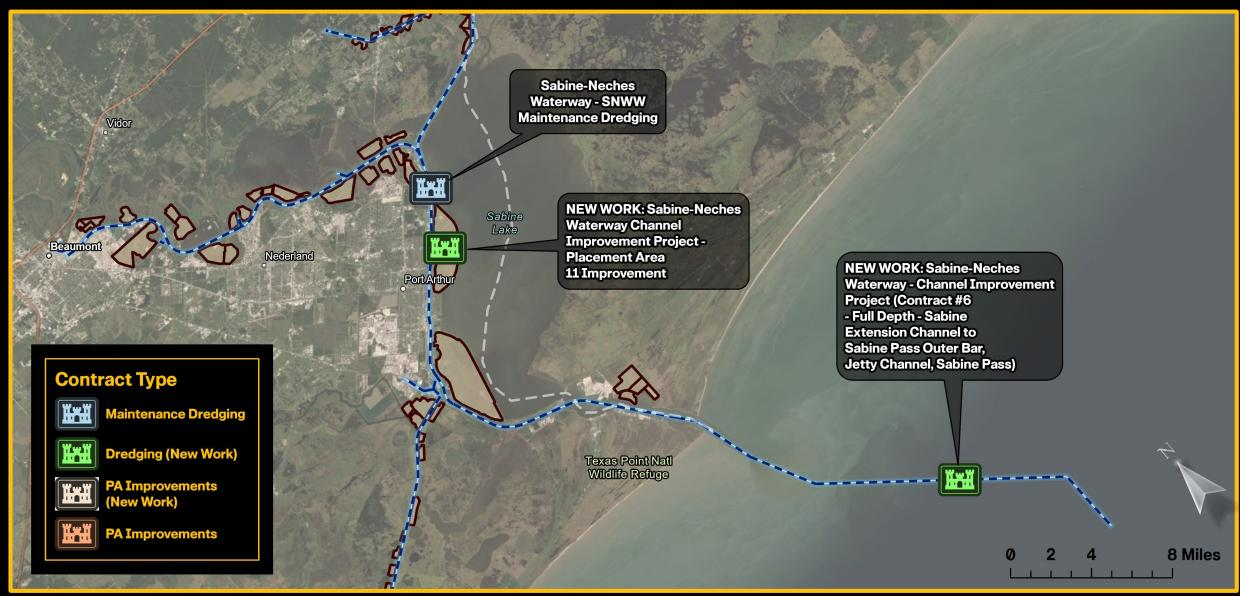






# U.S. ARMY CORPS OF ENGINEERS - GALVESTON DISTRICT SABINE - NECHES SHIP CHANNEL FY24 CONTRACTS

I.-.I



Source: Esri, Maxar, Earthstar Geographics, and the GIS User Community, Texas Parks & Wildlife, CONANP, Esri, HERE, Garmin, Foursquare, SafeGraph, FAO, METI/NASA, USGS, EPA, NPS



#### SABINE NECHES WATERWAY SNWW MAINTENANCE DREDGING



Gardens **Port Neches** Nederland 366 Viterbo 365 Groves Lakeview Port Arthur Sabine Lake 82 FY24 WEDA Contracts Maintenance Dredging Dredging (New Work) PA Improvements (New Work) PA Improvements Texas Parks & Wildlife, CONANP, Esri, HERE, Garmin, Foursquare, SafeGraph, METI/NASA, USGS, EPA, NF USDA, Source, Esri, Maxar, Earthstar Geographics, and the GIS User Community

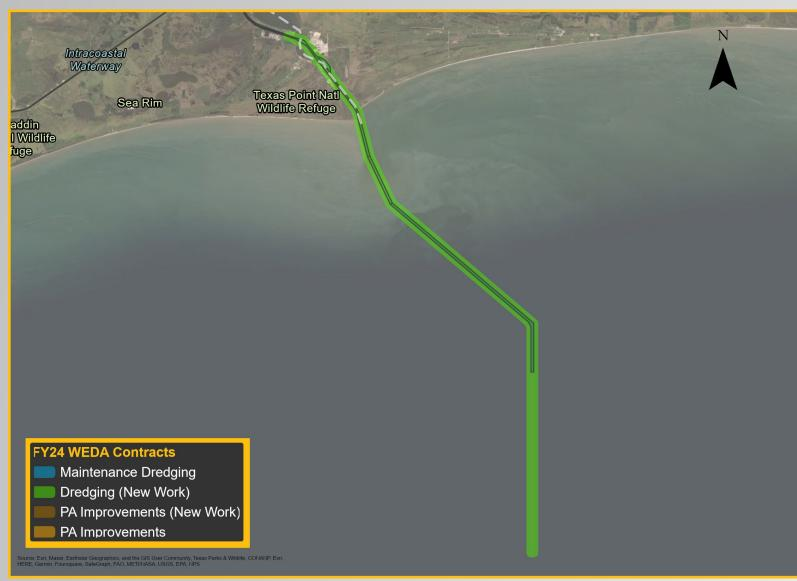
**LOCATION: Sabine Neches** Waterway **DREDGE TYPE: Pipeline PLACEMENT:** Upland/Confined QUANTITY: 3,000,000 DEPTH: 42 ft. + 2 ft. **ADVERTISE: 04/18/24 BID OPENING: 05/17/24 COMMENCE DREDGING: 08/02/24** DREDGE COMPLETE: 02/28/25 WORK RESTRICTIONS/WINDOW:



#### SABINE-NECHES WATERWAY – CHANNEL IMPROVEMENT PROJECT - CONTRACT #6 – FULL DEPTH - SABINE EXTENSION CHANNEL TO SABINE PASS OUTER BAR, JETTY CHANNEL, SABINE PASS



**U.S. ARMY** 



LOCATION: Sabine Extension to Sabine Pass, Outer Bar, Jetty Channel, Sabine Pass

**DREDGE TYPE: Hopper** 

**PLACEMENT: ODMDS** 

QUANTITY: 30,000,000

DEPTH: 52 ft. + 2 ft.

**ADVERTISE: 05/24/24** 

**BID OPENING: 06/25/24** 

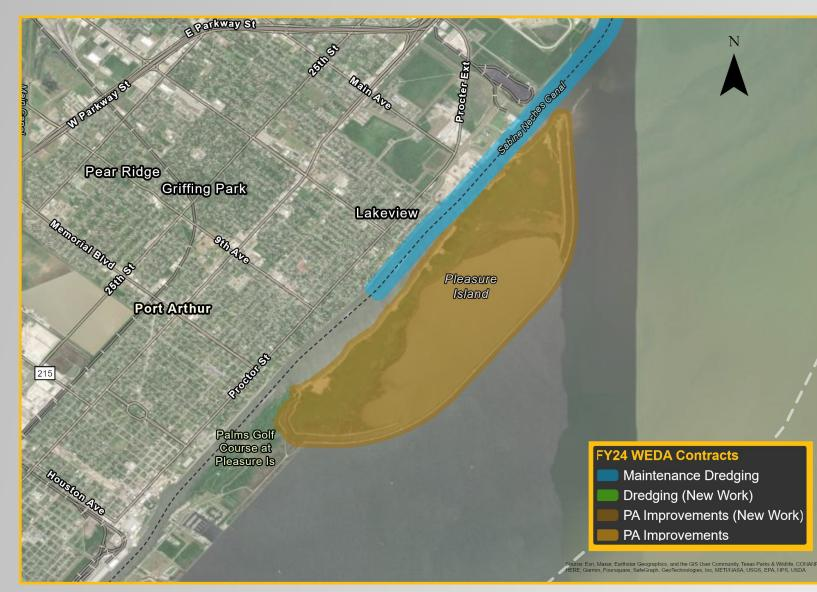
**COMMENCE DREDGING: 08/30/24** 

DREDGE COMPLETE: 04/02/29



## SABINE NECHES WATERWAY CHANNEL IMPROVEMENT PLACEMENT AREA 11 IMPROVEMENT





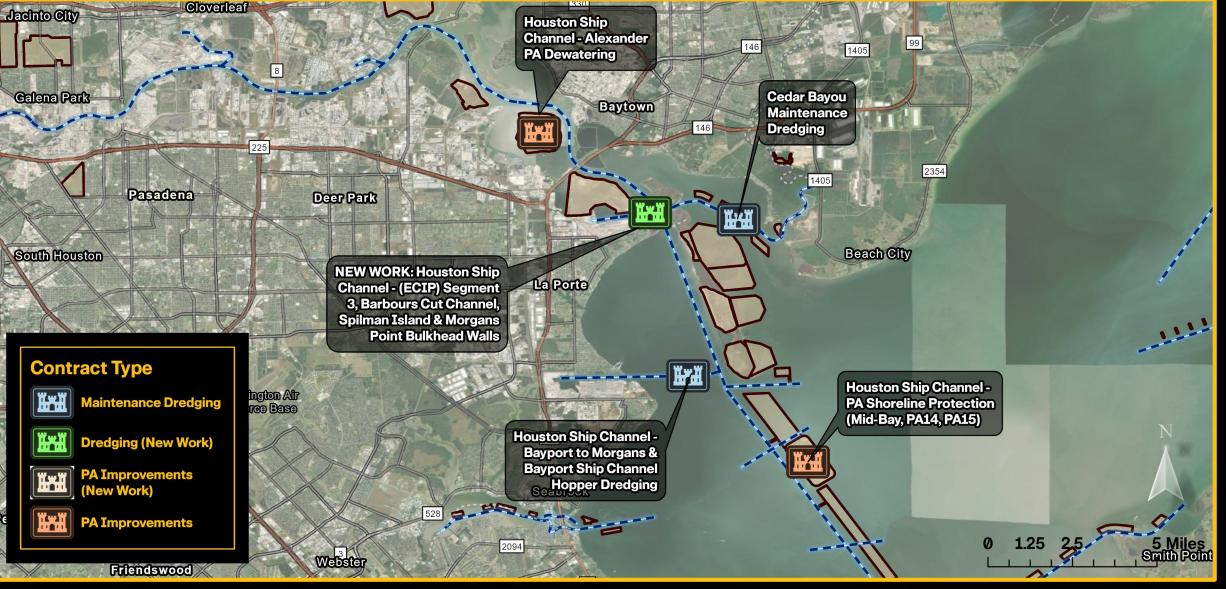
**LOCATION:** Sabine Neches Waterway **DREDGE TYPE: N/A PLACEMENT: Upland/Confined QUANTITY: N/A DEPTH: N/A ADVERTISE: 07/17/24 BID OPENING: 08/15/24 COMMENCE WORK: 02/03/25 COMPLETE WORK: 07/03/26** WORK RESTRICTIONS/WINDOW: NA



Pe

# U.S. ARMY CORPS OF ENGINEERS - GALVESTON DISTRICT HOUSTON SHIP CHANNEL FY24 CONTRACTS

Ĩ.



Source: Esri, Maxar, Earthstar Geographics, and the GIS User Community, City of Houston, HPB, Texas Parks & Wildlife, CONANP, Esri, HERE, Garmin, Foursquare, SafeGraph, METI/NASA, USGS, EPA, NPS, USDA



## HOUSTON SHIP CHANNEL ALEXANDER PA DEWATERING





LOCATION: HSC – Alexander PA Dewatering **DREDGE TYPE: NA PLACEMENT: Alexander Island QUANTITY: NA DEPTH: NA ADVERTISE: 03/15/24 BID OPENING: 04/15/24 COMMENCE WORK: 06/20/24 COMPLETE WORK: 01/01/25** WORK RESTRICTIONS/WINDOW:

# HOUSTON SHIP CHANNEL – ECIP SEGMENT 3, BARBOURS CUT CHANNEL, SPILMAN ISLAND AND MORGANS POINT BULKHEAD WALLS



**U.S. ARMY** 



**LOCATION: HSC – Barbours Cut Channel, Spilman Island and Morgans Point Bulkhead Walls** 

**DREDGE TYPE: Pipeline** 

PLACEMENT: Upland/ confined; Island Habitats (BU)

QUANTITY: 2,800,000

DEPTH: 48.5 ft. + 2 ft

**ADVERTISE (RFP): 12/20/23** 

PROPOSALS DUE: 1/20/24

**COMMENCE DREDGING: 05/18/24** 

DREDGING COMPLETE: 011/04/25



#### HOUSTON SHIP CHANNEL BAYPORT TO MORGANS AND BAYPORT SHIP CHANNEL HOPPER DREDGING



**Barbours Cut** 17X-446 N **Morgans Point** W Main St Atkinson Island La Porte **Houston Ship Channel** Little Cedar Bayou Park FY24 WEDA Contracts Maintenance Dredging Bayside Dredging (New Work) 146 Terrace PA Improvements (New Work) PA Improvements Shoreacres **Bayport Ship Channel Red Bluff** 

LOCATION: HSC - Bayport to Morgans & Bayport Ship Channel

**DREDGE TYPE: Hopper** 

PLACEMENT: ODMDS

QUANTITY: 4,000,000

DEPTH: 48.5 ft. + 2 ft

**ADVERTISE: 03/11/24** 

**BID OPENING: 04/09/24** 

**COMMENCE DREDGING: 06/19/24** 

DREDGE COMPLETE: 03/27/25



### HOUSTON SHIP CHANNEL PA SHORELINE PROTECTION – MID BAY, PA14, PA15





LOCATION: HSC – Shoreline Protection

**DREDGE TYPE: NA** 

PLACEMENT: Mid Bay, PA14, PA15

**QUANTITY: NA** 

**DEPTH: NA** 

**ADVERTISE: 04/12/24** 

**BID OPENING: 05/13/24** 

COMMENCE WORK: 07/22/24

COMPLETE WORK: 05/20/25



#### **CEDAR BAYOU MAINTENANCE DREDGING**



Evergreen Point Golf Course 1405 Bay Galveston Bay 1405 Cedar Bayou **FY24 WEDA Contracts** Maintenance Dredging Dredging (New Work) PA Improvements (New Work) PA Improvements HPB, Texas Parks & Wildlife, COVAIP, Esri, HERE, Garmin, Foursquare, Safet

LOCATION: Cedar Bayou

**DREDGE TYPE: Pipeline/Mechanical** 

PLACEMENT: Open Water Placement; Aquatic Habitats (BU)

QUANTITY: 300,000

DEPTH: 11 ft. + 2 ft

**ADVERTISE: 05/14/24** 

**BID OPENING: 06/14/24** 

**COMMENCE DREDGING: 08/15/24** 

DREDGE COMPLETE: 01/31/25



# U.S. ARMY CORPS OF ENGINEERS - GALVESTON DISTRICT GALVESTON HARBOR CHANNEL FY24 CONTRACTS





Source: Esri, Maxar, Earthstar Geographics, and the GIS User Community, Texas Parks & Wildlife, CONANP, Esri, HERE, Garmin, Foursquare, SafeGraph, GeoTechnologies, Inc, METI/NASA, USGS, EPA, NPS, USDA



## GALVESTON HARBOR AND CHANNEL PELICAN ISLAND PA IMPROVEMENTS





LOCATION: Galveston Harbor and Channel – Pelican Island PA Improvements

**DREDGE TYPE: NA** 

**PLACEMENT: NA** 

**QUANTITY: NA** 

**DEPTH: NA** 

**ADVERTISE: 01/17/24** 

**BID OPENING: 02/15/24** 

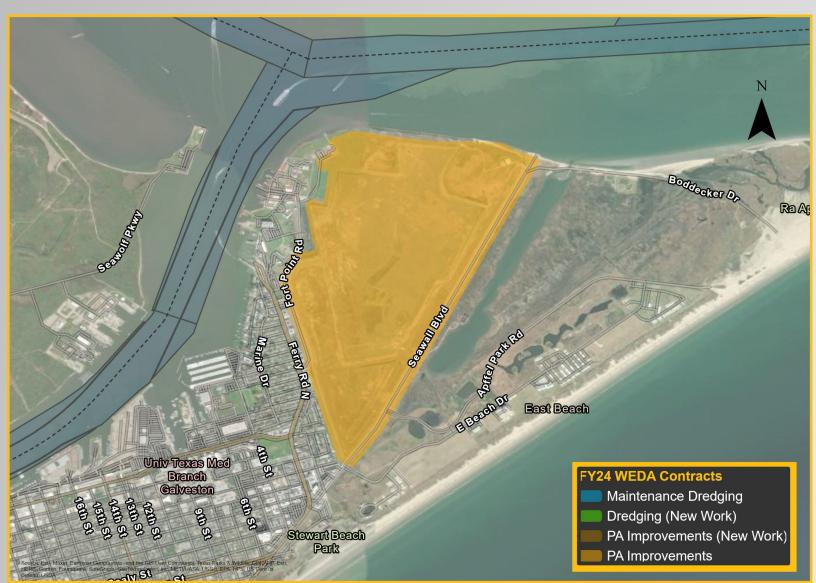
COMMENCE WORK: 04/15/24

COMPLETE WORK: 02/03/25



## GALVESTON HARBOR AND CHANNEL SAN JACINTO PA IMPROVEMENTS – PA MATOC SEED PROJECT





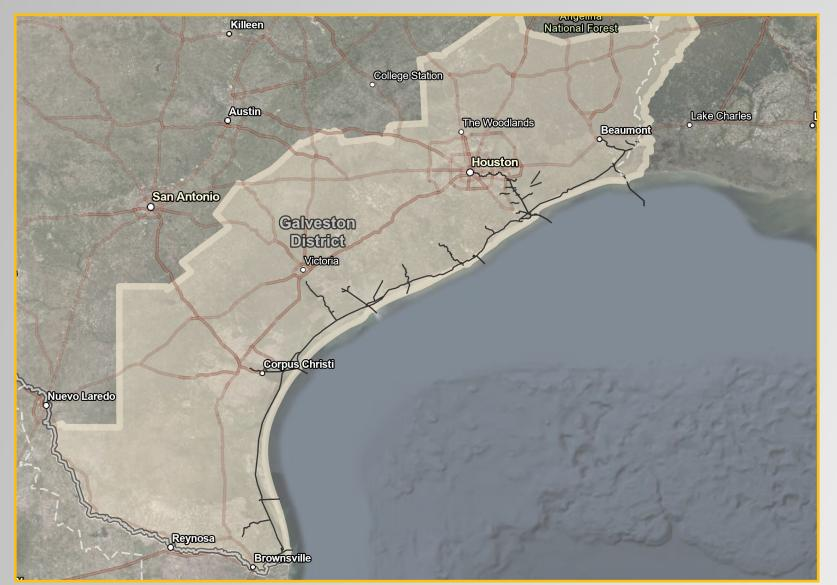
Channel – San Jacinto PA Improvements **DREDGE TYPE: NA PLACEMENT: NA QUANTITY: NA DEPTH: NA ADVERTISE: 06/21/24 BID OPENING: 07/23/24 COMMENCE WORK: 09/20/24 COMPLETE WORK: 09/23/25** WORK RESTRICTIONS/WINDOW:

**LOCATION: Galveston Harbor and** 



#### **PLACEMENT AREA MATOC**





**LOCATION: PA MATOC - Galveston** Harbor and Channel **DREDGE TYPE: NA PLACEMENT: NA QUANTITY: NA DEPTH: NA ADVERTISE: 06/21/24 BID OPENING: 07/23/24 COMMENCE WORK: 09/20/24 COMPLETE WORK: 09/23/28** WORK RESTRICTIONS/WINDOW:

WORK RESTRICTIONS/WINDOW: SEED Project for MATOC is currentlyFY24 San Jacinto PA Improvements Contract



### GALVESTON HARBOR AND CHANNEL GALVESTON HARBOR HOPPER DREDGING





**LOCATION: Galveston Harbor and Channel – Galveston Harbor DREDGE TYPE: Hopper PLACEMENT: ODMDS** QUANTITY: 2,500,000 DEPTH: 48 ft. + 2 ft **ADVERTISE: 03/27/24 BID OPENING: 04/26/24 COMMENCE DREDGING: 07/05/24** DREDGE COMPLETE: 02/04/25 WORK RESTRICTIONS/WINDOW:



# U.S. ARMY CORPS OF ENGINEERS - GALVESTON DISTRICT TEXAS CITY SHIP CHANNEL FY24 CONTRACTS





Source: Esri, Maxar, Earthstar Geographics, and the GIS User Community, Texas Parks & Wildlife, CONANP, Esri, HERE, Garmin, Foursquare, SafeGraph, GeoTechnologies, Inc, METI/NASA, USGS, EPA, NPS, USD/



## TEXAS CITY SHIP CHANNEL MAIN CHANNEL AND TURNING BASIN





**LOCATION:** Texas City Ship Channel - Main Channel and Turning Basin **DREDGE TYPE: Pipeline PLACEMENT:** Island Habitats (BU) QUANTITY: 1,500,000 DEPTH: 42 ft. + 2 ft. **ADVERTISE: 05/29/24 BID OPENING: 06/28/24 COMMENCE DREDGING: 09/01/24** DREDGE COMPLETE: 01/29/25 WORK RESTRICTIONS/WINDOW:



# U.S. ARMY CORPS OF ENGINEERS - GALVESTON DISTRICT FREEPORT SHIP CHANNEL FY24 CONTRACTS



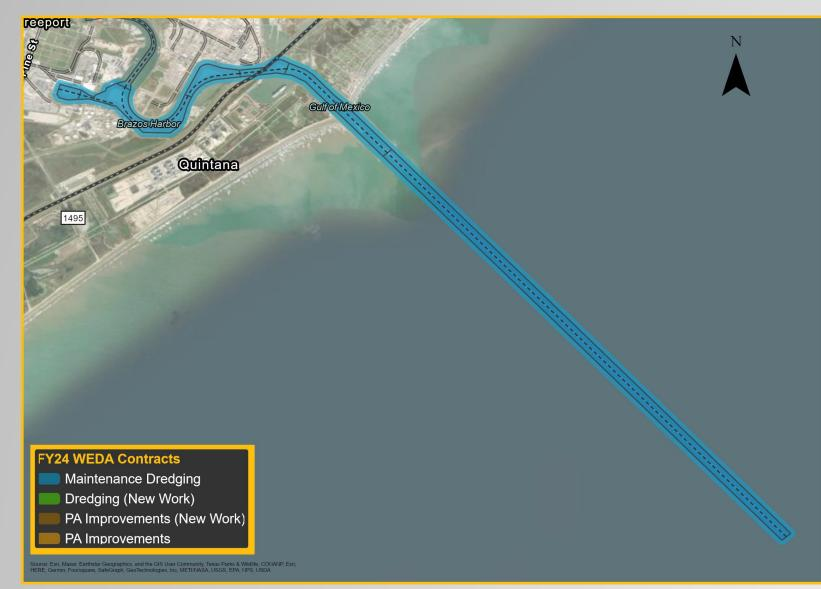


Source: Esri, Maxar, Earthstar Geographics, and the GIS User Community, Texas Parks & Wildlife, CONANP, Esri, HERE, Garmin, Foursquare, SafeGraph, GeoTechnologies, Inc, METI/NASA, USGS, EPA, NPS, USDA



#### FREEPORT HARBOR JETTY CHANNEL AND INSIDE CHANNEL SATOC





LOCATION: Freeport Harbor – Entrance and Jetty Channels

**DREDGE TYPE: Hopper** 

**PLACEMENT: ODMDS** 

QUANTITY: 2,000,000

DEPTH: 46 ft. + 2 ft

**ADVERTISE: 08/24/23** 

**BID OPENING: 10/11/23** 

**COMMENCE DREDGING: 12/11/23** 

DREDGE COMPLETE: 02/10/24



#### **FREEPORT HARBOR – SATOC TASK ORDER 1**



reeport Bo Cullo Maxico Quintana 1495 **FY24 WEDA Contracts** Maintenance Dredging Dredging (New Work) PA Improvements (New Work) PA Improvements tar, Earthstar Geographics, and the GIS User Community, Texas Parks & Wildlife, CONANP, joursquare, SafeGraph, GeoTechnologies, Inc. METI/NASA, USGS, EPA, NPS, USDA

**LOCATION:** Freeport Harbor **DREDGE TYPE: Hopper PLACEMENT: ODMDS** QUANTITY: 2,000,000 DEPTH: 46 ft. + 2 ft **ADVERTISE: 08/13/24 BID OPENING: 08/23/24 COMMENCE DREDGING: 10/18/24 DREDGE COMPLETE: 01/31/25** WORK RESTRICTIONS/WINDOW:



#### **FREEPORT PA 1 DIKE RAISE**





**LOCATION: Freeport PA 1 DREDGE TYPE: NA PLACEMENT: PA 1 QUANTITY: NA DEPTH: NA ADVERTISE: 06/10/24 BID OPENING: 07/10/24 COMMENCE WORK: 09/05/24 DREDGE WORK: 05/16/25** WORK RESTRICTIONS/WINDOW:



# U.S. ARMY CORPS OF ENGINEERS - GALVESTON DISTRICT GULF INTRACOASTAL WATERWAY FY24 CONTRACTS





Texas Parks & Wildlife, CONANP, Esri, HERE, Garmin, FAO, NOAA, USGS, EPA, NPS, Source: Esri, Maxar, Earthstar Geographics, and the GIS User Communit



#### GULF INTRACOASTAL WATERWAY – HIGH ISLAND TO CAUSEWAY W / CHOCOLATE BAYOU AND CHANNEL TO PORT BOLIVAR MAINTENACE DREDGING



U.S. ARMY



LOCATION: GIWW – High Island to Causeway w/Chocolate Bayou and Channel to Port Bolivar

**DREDGE TYPE: Pipeline** 

PLACEMENT: Upland/Confined, Open Water Placement/Aquatic Habitats (BU)

QUANTITY: 1,140,000

DEPTH: 17 ft. + 1 ft.

**ADVERTISE: 06/05/24** 

**BID OPENING: 07/05/24** 

**COMMENCE DREDGING: 08/28/24** 

**DREDGE COMPLETE: 02/05/25** 



## **GULF INTRACOASTAL WATERWAY** FREEPORT TO UPPER MATAGORDA BAY WITH CHANNEL TO PALACIOS **MAINTENANCE DREDGING**





**LOCATION: GIWW - Freeport to** Upper Matagorda Bay w/Channel to **Palacios** 

**DREDGE TYPE: Pipeline** 

**PLACEMENT:** Upland/Confined, **Open Water Placement/Aquatic** Habitats (BU)

QUANTITY: 2,000,000

DEPTH: 17 ft. + 1 ft.

**ADVERTISE: 02/06/24** 

**BID OPENING: 03/07/24** 

**COMMENCE DREDGING: 04/25/24** 

DREDGE COMPLETE: 08/31/24



## GULF INTRACOASTAL WATERWAY PA 118A IMPROVEMENTS – MATAGORDA TO CORPUS CHRISTI





LOCATION: GIWW – PA 118A Improvements - Matagorda Bay to Corpus Christi Bay

**DREDGE TYPE: NA** 

**PLACEMENT: 118A** 

**QUANTITY: NA** 

**DEPTH: NA** 

**ADVERTISE: 07/08/24** 

**BID OPENING: 08/07/24** 

COMMENCE WORK: 10/03/24

COMPLETE WORK: 03/21/25



## GULF INTRACOASTAL WATERWAY MATAGORDA BAY TO CORPUS CHRISTI BAY MAINTENANCE DREDGING



Refugio Aransas sboro National Wildlife Refuge GIWW Fulton FY24 WEDA Contracts Aransas Pass ydia Ann Maintenance Dredging Dredging (New Work) Channel Ingleside PA Improvements (New Work) **PA Improvements** Port Aransas

LOCATION: GIWW - Matagorda Bay to Corpus Christi Bay

**DREDGE TYPE:** Pipeline

PLACEMENT: Upland/Confined, Open Water Placement, Aquatic Habitats (BU), Island Habitats (BU)

QUANTITY: 1,200,000

DEPTH: 16 ft. + 2 ft.

**ADVERTISE: 06/17/24** 

**BID OPENING: 07/17/24** 

**COMMENCE DREDGING: 09/11/24** 

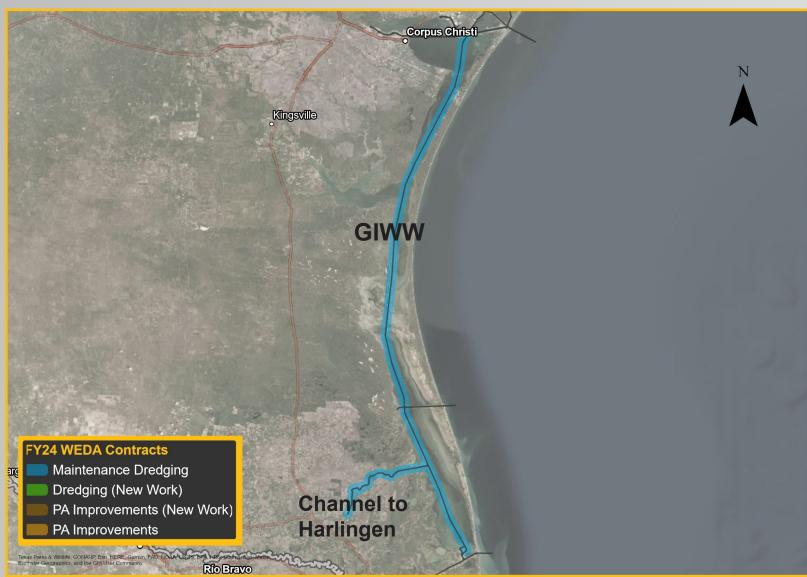
DREDGE COMPLETE: 02/14/24

WORK RESTRICTIONS/WINDOW: Whooping Crane; No work 01 Nov to 30 Apr



### **GULF INTRACOASTAL WATERWAY CORPUS CHRISTI BAY TO PORT ISABEL W/CHANNEL TO HARLINGEN MAINTENANCE DREDGING**





LOCATION: GIWW-Corpus Christi Bay to Port Isabel w/Channel to Harlingen

**DREDGE TYPE: Pipeline** 

**PLACEMENT:** Upland/Confined, **Open Water Placement/Aquatic** Habitats (BU)

**QUANTITY: 1,150,000** 

DEPTH: 14 ft. + 1 ft.

**ADVERTISE: 06/19/24** 

**BID OPENING: 07/19/24** 

COMMENCE DREDGING: 09/10/24

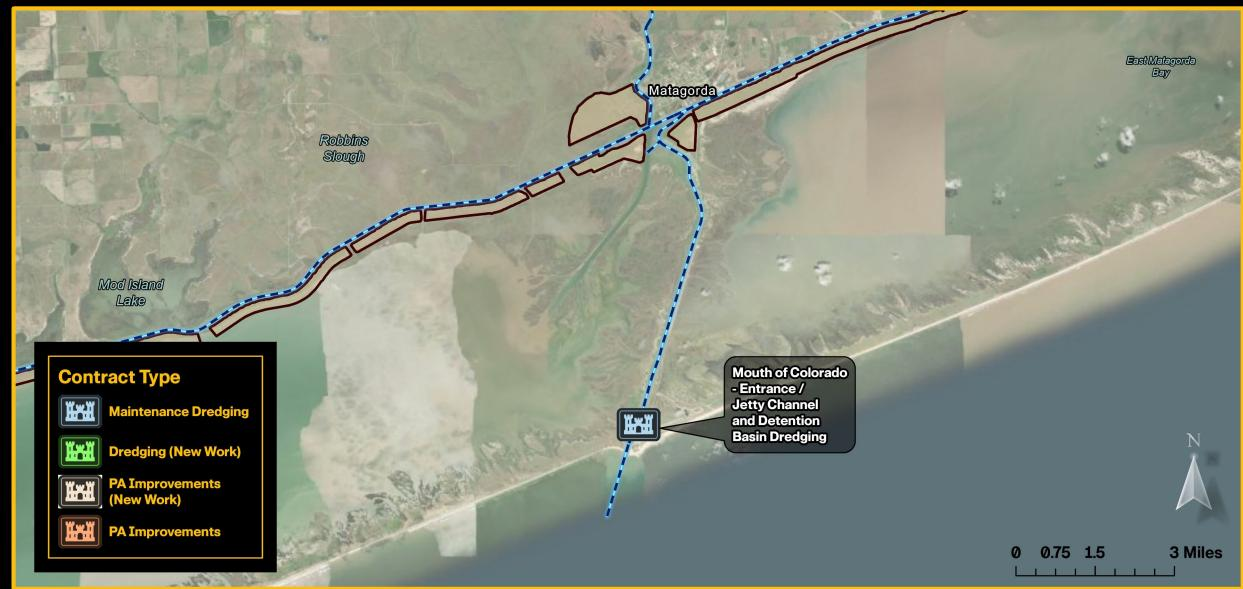
DREDGE COMPLETE: 04/30/25

WORK RESTRICTIONS/WINDOW: SAV – Closed Mar 01 – Oct 31



# U.S. ARMY CORPS OF ENGINEERS - GALVESTON DISTRICT MOUTH OF THE COLORADO RIVER FY24 CONTRACTS

I. M



Source: Esri, Maxar, Earthstar Geographics, and the GIS User Community, Texas Parks & Wildlife, CONANP, Esri, HERE, Garmin, Foursquare, SafeGraph, GeoTechnologies, Inc, METI/NASA, USGS, EPA, NPS, USDA



## MOUTH OF COLORADO RIVER ENTRANCE, JETTY CHANNEL AND DETENTION BASIN DREDGING





LOCATION: Mouth of Colorado River – Entrance, Jetty Channel and Detention Basin

**DREDGE TYPE: Pipeline** 

PLACEMENT: Beach Nourishment/Nearshore Place (BU)

QUANTITY: 1,000,000

DEPTH: 15 ft. + 2 ft

**ADVERTISE: 07/08/24** 

**BID OPENING: 08/07/24** 

**COMMENCE DREDGING: 10/03/24** 

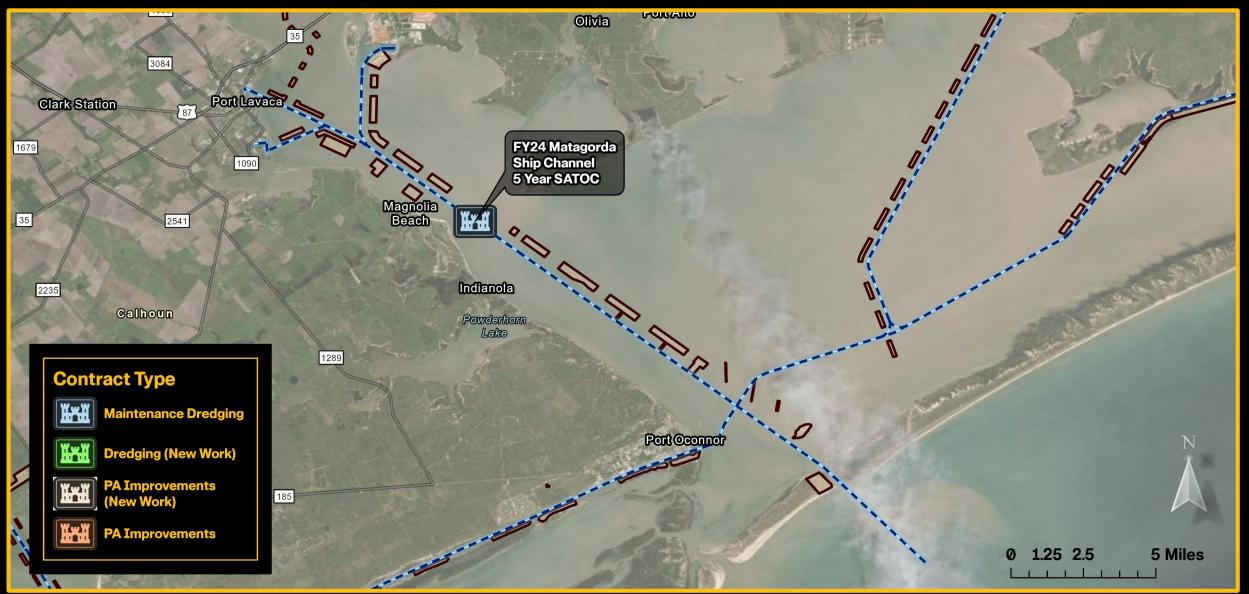
DREDGE COMPLETE: 03/31/24

WORK RESTRICTIONS/WINDOW: 15 Mar – 30 Sep Nesting Sea Turtles



# U.S. ARMY CORPS OF ENGINEERS - GALVESTON DISTRICT MATAGORDA SHIP CHANNEL FY24 CONTRACTS





Texas Parks & Wildlife, CONANP, Esri, HERE, Garmin, Foursquare, SafeGraph, METI/NASA, USGS, EPA, NPS, USDA, Source: Esri, Maxar, Earthstar Geographics, and the GIS User Community



## **MATAGORDA SHIP CHANNEL - 5-YEAR SATOC**



са Magnolia Beach Indianola Powderhorn Lake 1289 **FY24 WEDA Contracts** Maintenance Dredging Dredging (New Work) PA Improvements (New Work) Port Oconnor PA Improvements arks & Wildlife, CONANP, Esri, HERE, Garmin, Foursquare, SafeGraph, METI/NASA, USGS, EPA, NPS Source: Esri, Maxar, Earthstar, Geographics, and the GIS Liver Community

LOCATION: Matagorda Ship Channel DREDGE TYPE: Pipeline PLACEMENT: Upland/Confined, Open Water Placement/Aquatic Habitats (BU) QUANTITY: 3,000,000 DEPTH: 38 ft. + 2 ft ADVERTISE: 06/20/24

**BID OPENING: 07/22/24** 

**COMMENCE DREDGING: N/A** 

DREDGE COMPLETE: N/A



# U.S. ARMY CORPS OF ENGINEERS - GALVESTON DISTRICT CORPUS CHRISTI SHIP CHANNEL FY24 CONTRACTS





Texas Parks & Wildlife, CONANP, Esri, HERE, Garmin, Foursquare, SafeGraph, METI/NASA, USGS, EPA, NPS, USDA, Source: Esri, Maxar, Earthstar Geographics, and the GIS User Community



## CORPUS CHRISTI SHIP CHANNEL INNER BASIN TO VIOLA MAINTENANCE DREDGING





LOCATION: Corpus Christi Ship Channel – Inner Basin to Viola

**DREDGE TYPE: Pipeline** 

PLACEMENT: Upland/Confined, Open Water, Placement/Aquatic Habitats (BU), Island Habitats (BU)

QUANTITY: 3,000,000

DEPTH: CCSC 54 ft. + 2 + 2 ft; La Quinta 47 ft. + 2 + 2; Rincon 14 ft. + 2

**ADVERTISE: 03/13/24** 

**BID OPENING: 04/12/24** 

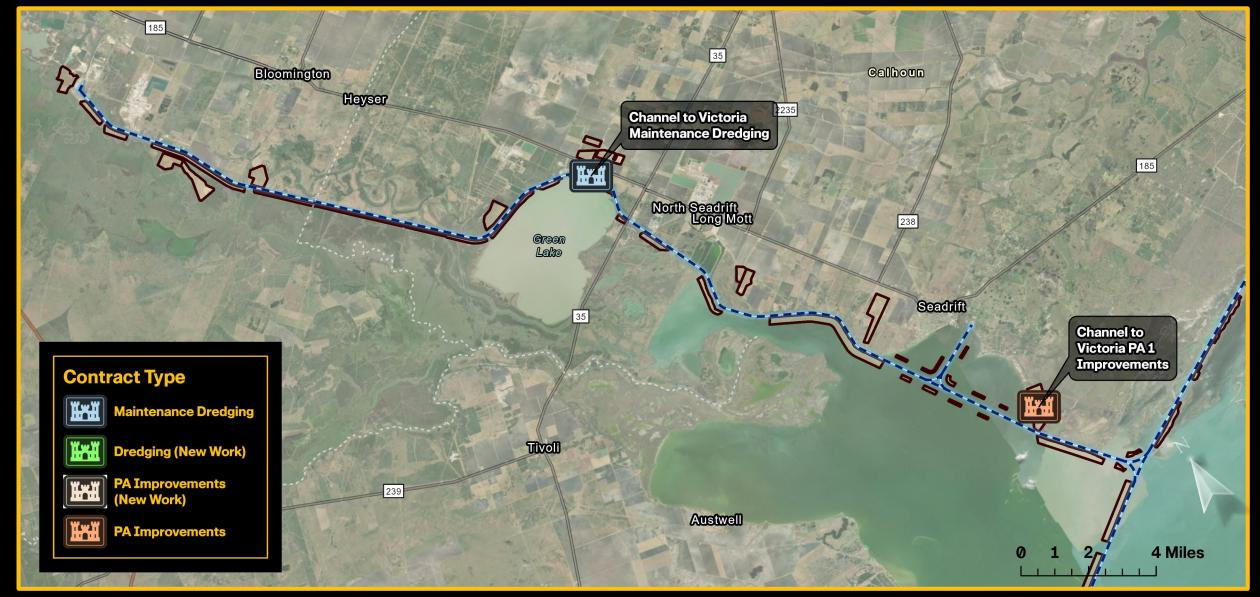
**COMMENCE DREDGING: 06/16/24** 

DREDGE COMPLETE: 02/21/25



# U.S. ARMY CORPS OF ENGINEERS - GALVESTON DISTRICT CHANNEL TO VICTORIA FY24 CONTRACTS





Texas Parks & Wildlife, CONANP, Esri, HERE, Garmin, Foursquare, SafeGraph, METI/NASA, USGS, EPA, NPS, USDA, Source: Esri, Maxar, Earthstar Geographics, and the GIS User Communit



#### **CHANNEL TO VICTORIA MAINTENANCE DREDGING**



Heyser Port Lavaca **Clark Station** 1679 35 2541 McFaddin Green urri Lake 2235 Calhoun North Seadrift Long Mott 35 1289 239 Tivoli 238 185 Seadrift Austwell **FY24 WEDA Contracts** Maintenance Dredging Dredging (New Work) PA Improvements (New Work) PA Improvements 1/4 Ke & Wildlife, COLIANP, Ess, HERE, Garmin, Foursquare, SafeGraph, MET//NASA, USGS, EPA, NPS, Waves, Fasti Marce, Fasti Andre Casaran bion, and the CIS-Mandomannihi Marce Andre Marce Andre Marce Andre Andr

**LOCATION:** Channel to Victoria **DREDGE TYPE: Pipeline PLACEMENT:** Upland/Confined, **Open Water Placement / Aquatic** Habitats (BU), Island Habitats (BU) QUANTITY: 1,000,000 DEPTH: 14 ft. + 2 ft. **ADVERTISE: 07/15/24 BID OPENING: 08/14/24 COMMENCE DREDGING: 10/25/24** 

DREDGE COMPLETE: 04/18/25

WORK RESTRICTIONS/WINDOW: Whooping Crane, 15 Oct to 15 Apr



## CHANNEL TO VICTORIA PA 1 IMPROVEMENT



**FY24 WEDA Contracts** Maintenance Dredging Dredging (New Work) PA Improvements (New Work) PA Improvements ics, and the GIS User Community, Esri Community Maps

LOCATION: Channel to Victoria – PA 1

**DREDGE TYPE: NA** 

PLACEMENT: Upland/Confined, Open Water Placement / Aquatic Habitats (BU), Island Habitats (BU)

QUANTITY: NA DEPTH: 14 ft. + 2 ft. ADVERTISE: 07/09/24 BID OPENING: 08/09/24 COMMENCE WORK: 10/04/24 COMPLETE WORK: 04/10/25

Whooping Crane, 15 Oct to 15 Apr



# U.S. ARMY CORPS OF ENGINEERS - GALVESTON DISTRICT





#### BRAZOS ISLAND HARBOR ENTRANCE / JETTY CHANNELS W/OPTIONAL BEACH PLACEMENT MAINTENANCE DREDGING



adre Blvd **BU - Beach** Nourishment South Padre Island Padre Elvd 100 **FY24 WEDA Contracts** Maintenance Dredging Dredging (New Work) PA Improvements (New Work) PA Improvements Isla Blanca P **Maintenance Dredging Location** 

LOCATION: BIH – Entrance / Jetty Channels

**DREDGE TYPE: Hopper** 

**PLACEMENT: ODMDS / Beach** 

**QUANTITY: 450,000** 

DEPTH: 44 ft. + 2 ft

**ADVERTISE: 05/20/24** 

**BID OPENING: 06/19/24** 

**COMMENCE DREDGING: 08/12/24** 

**DREDGE COMPLETE: 10/18/24** 

WORK RESTRICTIONS/WINDOW: Closed 01 APR – 30 NOV; 15 MAR – 30 SEP



#### BRAZOS ISLAND HARBOR CHANNEL IMPROVEMENT PROJECT – SEGMENT B





LOCATION: Brazos Island Harbor Channel Improvement Project – Segment B

**DREDGE TYPE: Pipeline** 

**PLACEMENT:** Upland/Confined

QUANTITY: 7,850,000

DEPTH: 48 ft. + 2 ft

**ADVERTISE: 01/03/24** 

**BID OPENING: 02/02/24** 

**COMMENCE DREDGING: 05/01/24** 

DREDGE COMPLETE: 02/27/26

# **QUESTIONS – COMMENTS?**







Ĩ.

 Contract Info
 Contract Milestones

 Active Dredges

 Dredge Name: B.E. Lindholm

 Type: Hopper

 Polett: Brazos Island Harbor

 Dredge Name: C.R. McCaskill

 Type: Rpeline

 Project: Houston Ship Channel

 Last Position Update: 6/22/2023

 Dredge Name: Carolina

 Type: Rpeline

 Project: Brazos Island Harbor

 Dredge Name: Carolina

 Type: Rpeline

 Polett: Bolivar Kristi Ship Channel

 Last Position Update: 6/22/2023

 Dredge Name: Carolina

 Type: Rpeline

 Project: Corpus Christi Ship Channel

 Last Position Update: 6/22/2023

 Dredge Name: Cance Carolina

 Type: Rpeline

 Project: Corpus Christi Ship Channel

 Last Position Update: 6/22/2023

 Dredge Name: Lavace

 Type: Rpeline

 Project: Gorpus Christi Bay

 Last Position Update: 6/22/2023

 Dredge Name: Lavace

 Type: Rpeline

 Project: Give Update: 6/22/2023