NATIONAL DREDGING QUALITY MANAGEMENT (DQM) PROGRAM

GULF WEDA CHAPTER MEETING NOVEMBER 2016

VERN GWIN, PROGRAM DIRECTOR NATIONAL DQM CENTER





PRESENTATION OUTLINE

- 2016 ACCOMPLISHMENTS
- SPECIAL ANALYSES
- PLANS FOR 2017





2016

- Pipeline Pipeline
 - ► HQ's Coordination
 - ► Industry Meetings
 - **▶** District Coordination
 - ► Government plant Implementation
 - ► Major Dev Effort
 - OBS/Database/Viewer
 - ► Spec Version Changes
 - ► DPIP's



More 2016

- ODDES Dev, Pilot
- Website changes
- Data to ERDC
- Cycle Logic/ACS redo
- Pipeline Special Analysis
- Dredge Fundamentals Course
- Dredging Short Course

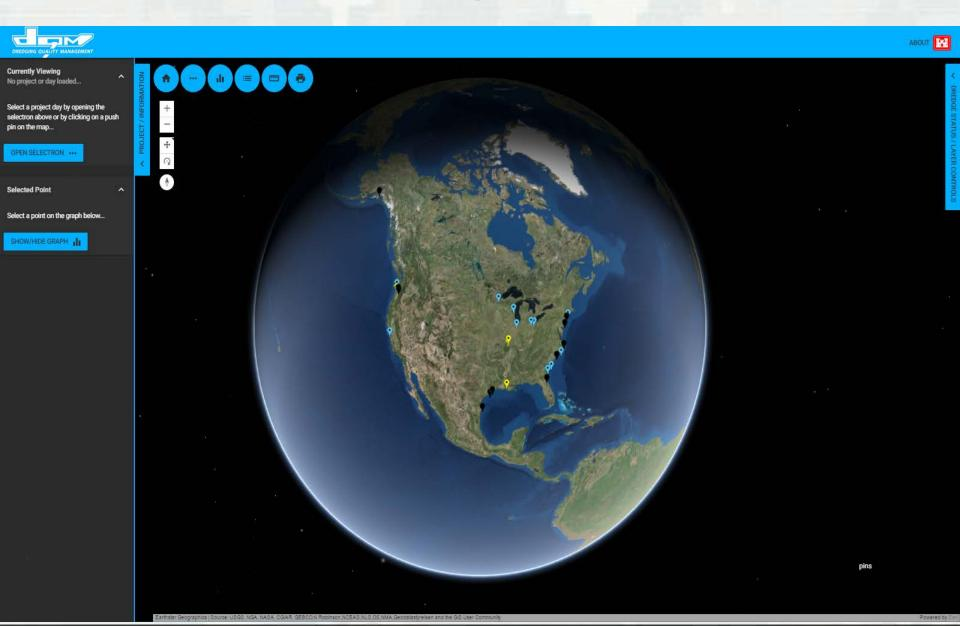


Pipeline Implementation

- Industry/Corps Meeting in ATL
- Hashed out final Data Parameters
 - ▶ Reduced from 35 to 10
- Comments/Responses
- Mobile District Initial Implementation
 - ► SAD will follow
- Final Specs on Website



New DQM Pipeline Viewer



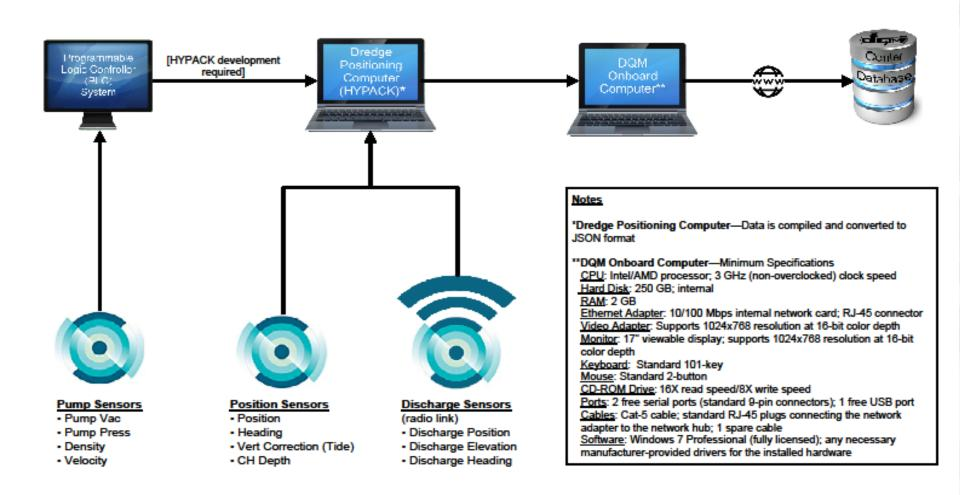
Government Plant Implementation Lessons Learned

- Government plants were mostly fully instrumented.
- Driver for standard dredging software needed to be developed.
- Interface between PLC and dredge computer was a challenge due to all dredges having unique systems.
- Better than expected coverage using cell for data transmission from dredge.

National Dredging Quality Management Program (DQM)

Pipeline Data Flow Sensor-Based Parameters

(per Compliance Specification)

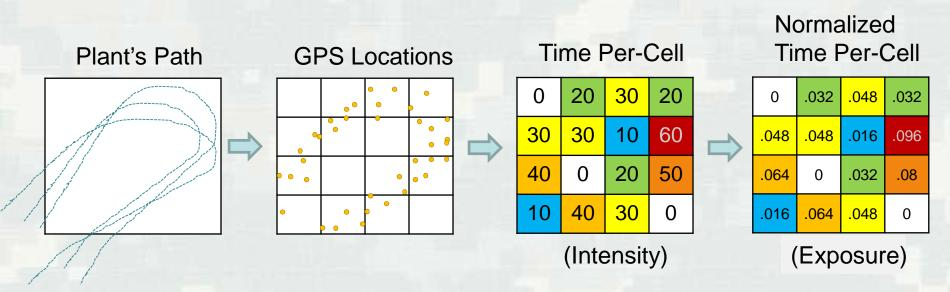


Dredge Intensity Model

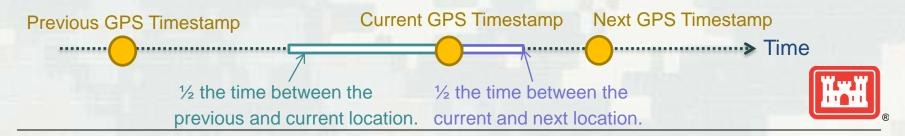
- ✓ Software tool which takes the results of the mathematical model and creates products compatible with prominent GIS applications
- √ Vessel transit tracks delineating areas of high traffic use
- ✓ Generation of relevant geospatial metadata for the product including processing history sections



Data Transformation



- Time spent at each location is calculated
- GPS locations are converted to UTM, and a grid is constructed
- Time per-location is accumulated within cells of a grid
- Values are normalized based on the cell size, final units are seconds per meter squared.



Flexible Gridding Parameters

- Select any number of DQM database export files
- Choice of grid cell size
 - ▶ 100 m
 - ▶ 50 m
 - ▶ 25 m
 - ▶ 10 m
- Interpolation on/off

- Define timeframe
- Filter to only use
 - **▶** Transit
 - Active dredging by drag arms
 - ► Or no filter
- Define a domain
 - ▶ By extent
 - ▶ With a shape file
- Grid origin

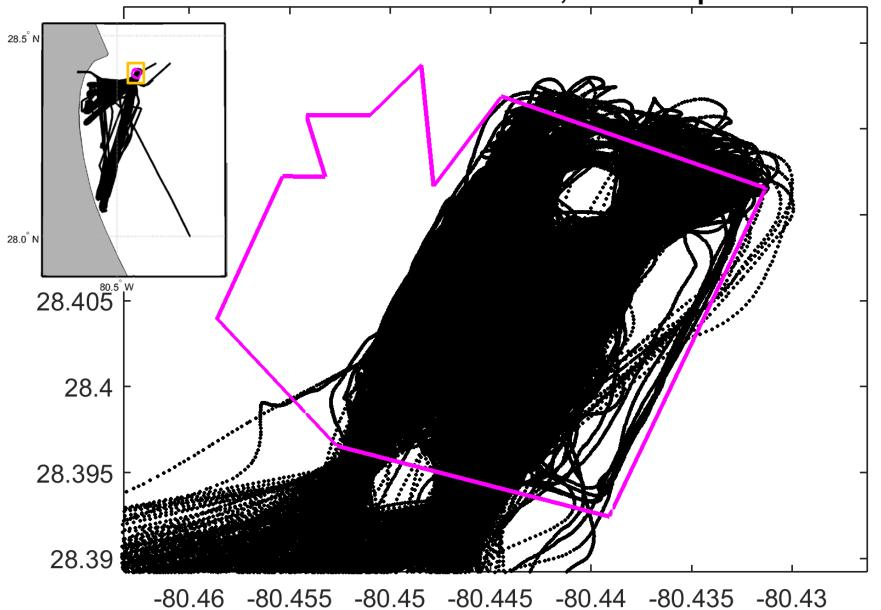


Example with Borrow Area

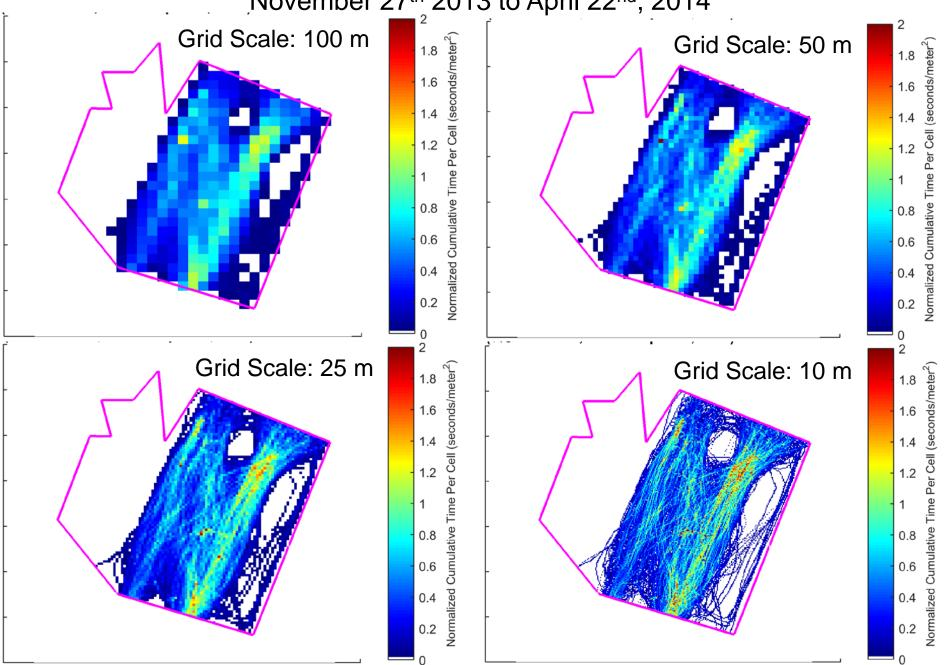
- The example project was in 2013 2014
- Do not filter by dredge state (use all points)
- Define the borrow area domain with a shapefile
- Test each of the 4 grid cell sizes:
 100 m, 50 m, 25 m, 10 m



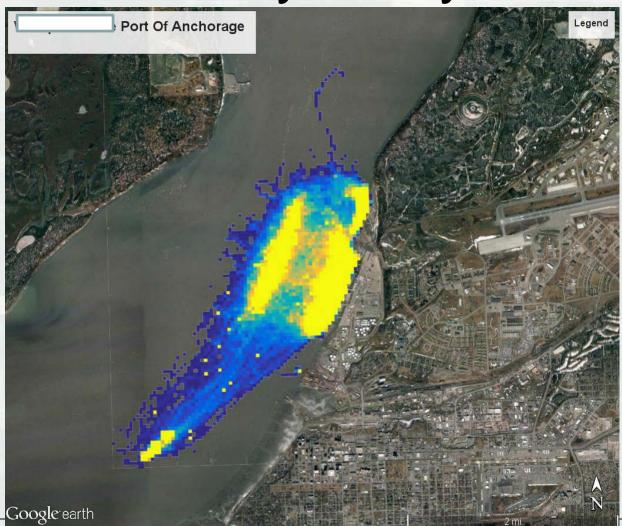
All GPS Data from November 27, 2013 to April 22 2014



Vessel location at Brevard County, FL November 27th 2013 to April 22nd, 2014



Port of Anchorage Dredging Intensity Analysis



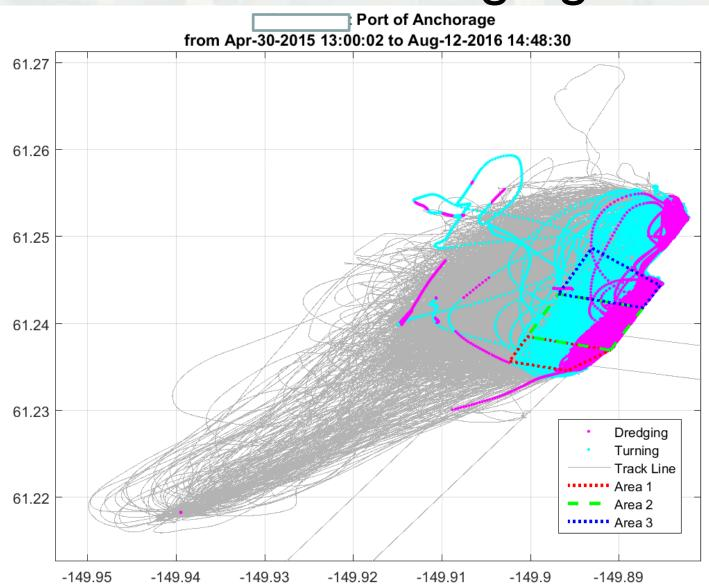


Purpose/Objectives

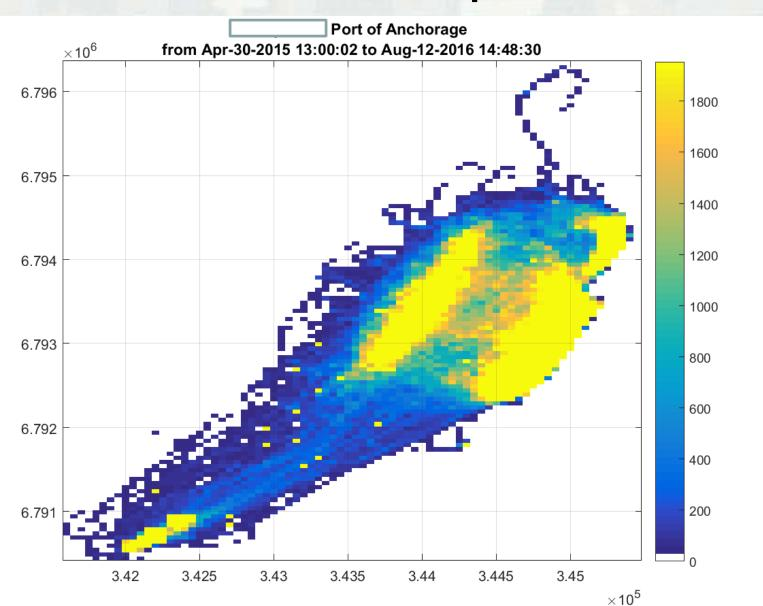
- Purpose: To review the last five years of dredging to determine the dredging tendencies along the Port of Anchorage adjacent to the port docking areas.
- Objectives: Determine impacts to normal operations if a phased construction of new port bulkhead work is performed.



Tracks & Dredging



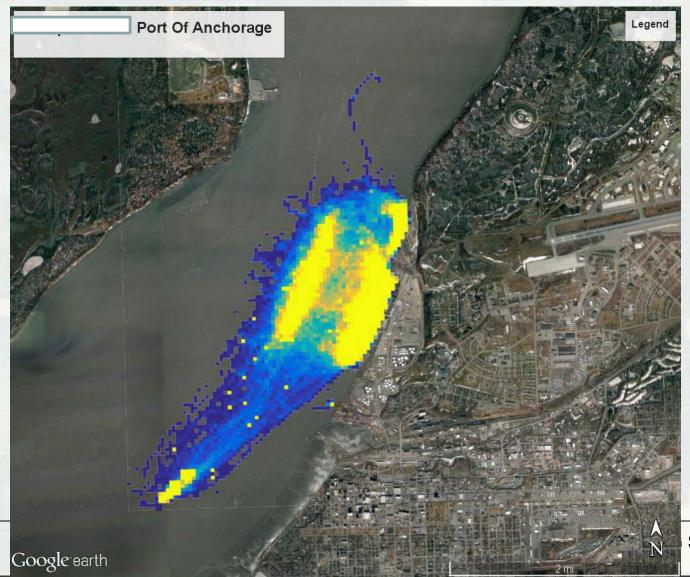
Heat Map





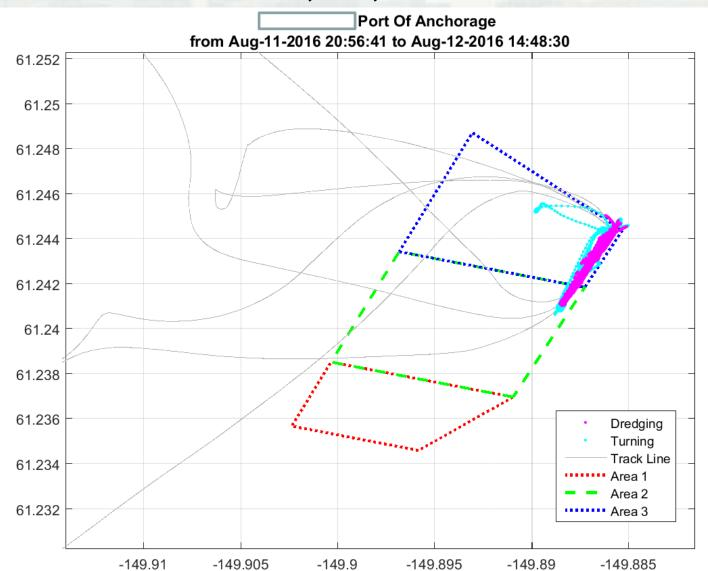
NG®

Google Earth Overlay

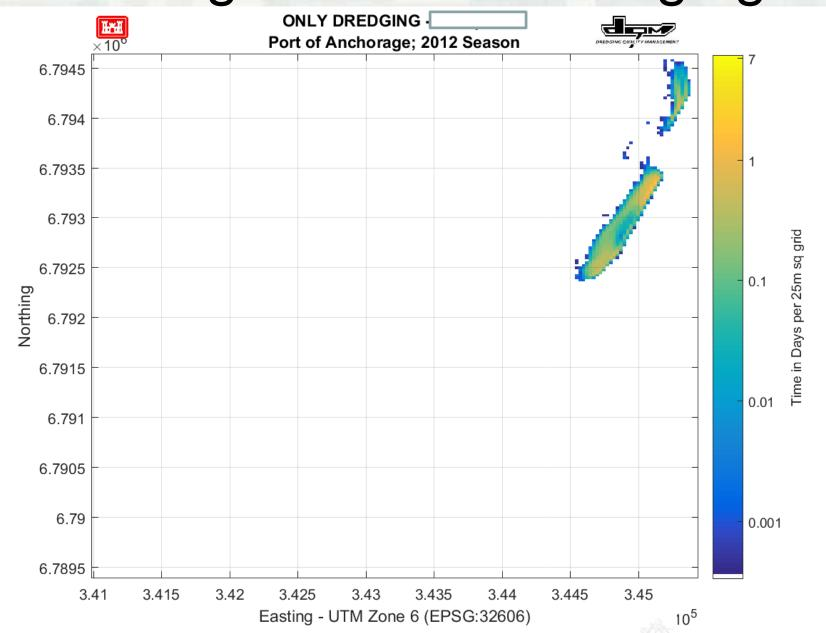




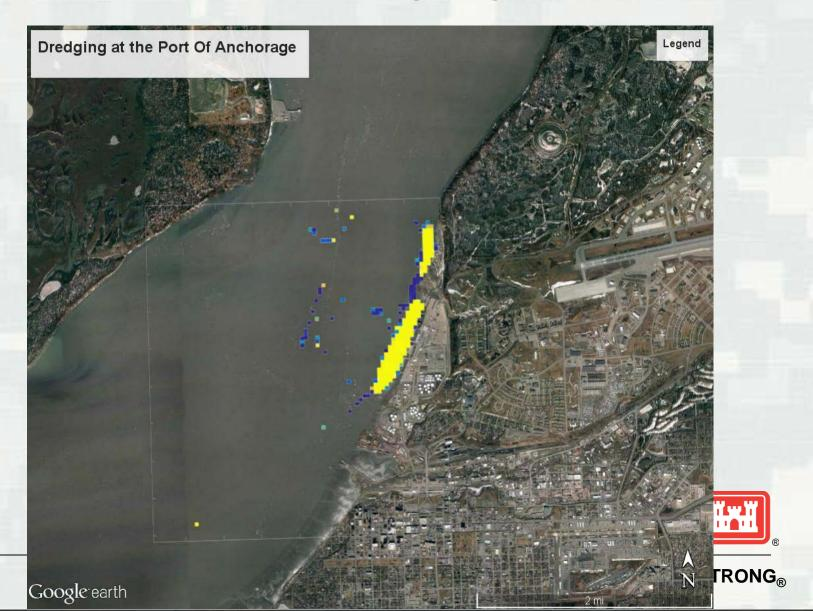
Area 1, 2, and 3



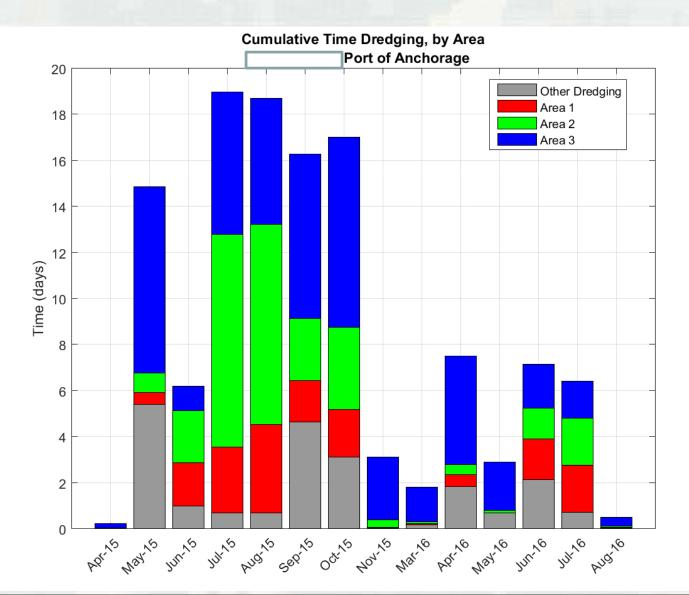
Filtering our all but Dredging



Where actual dredging occurred

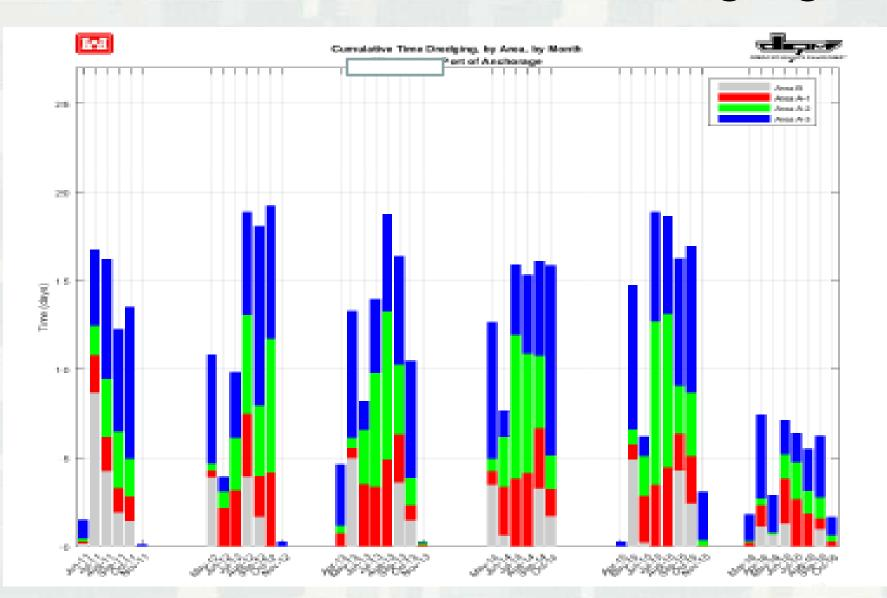


Dredging by area, by Month

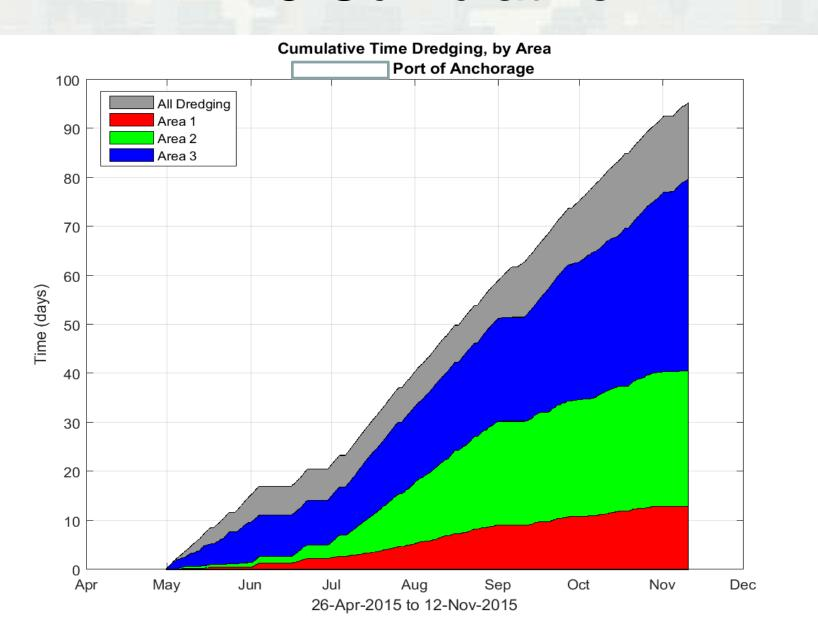




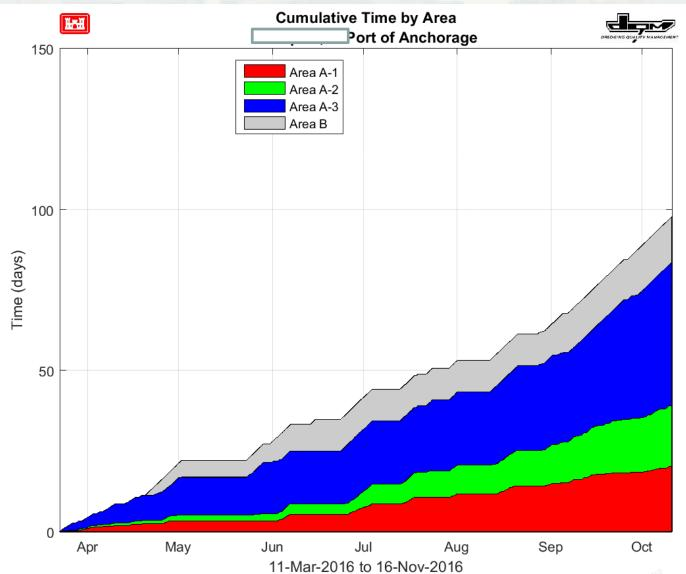
Cumulative Annual Dredging



FY15 Cumulative



Cumulative Monthly by Area







2017

- Private Pipeline Monitoring
- New Customers/More Customer Service
- ODESS Implementation
- Dev
 - ► V2.9, V3.0, Portal, ACS, Desktop tools, Management Tools, Enhance Dredge Intensity Model



More 2017

- Technical Advancements
 - ► Cloud, Machine Learning, OSIsoft
- Personnel Changes
- Alaska Analysis
- DQM, DIS and RMS
- Training on New DQM Tools



NEW



PORTAL





Administration





Plots

Tools



Export

Website



Certifications/QA

Dashboard



Payments



DQM Viewer

DREDGING QUALITY MANAGEMENT



Training







THE NATIONAL DREDGING QUALITY MANAGEMENT PROGRAM

The DQM Program is a partnership between the Corps and the dredging industry for automated monitoring of dredge activities.

Onboard sensors provide near-real-time data that allows for immediate response to emerging situations.

Districts can use the web-based DQM software to view, analyze, report on, and export dredging data.

The data can be used to improve business practice, ensure environmental compliance, and increase our understanding of dredging science and technology.



Question/Comments?

