WEDA Gulf Coast Chapter November 19, 2015



CPRA Active Restoration Projects & Near-Term Outlook

 \mathbf{V}

Brad Miller, Project Manager CPRA

committed to our coast

In **1990's**,

The beginning of coastal/ecosystem restoration/dredging in Louisiana these were considered big:

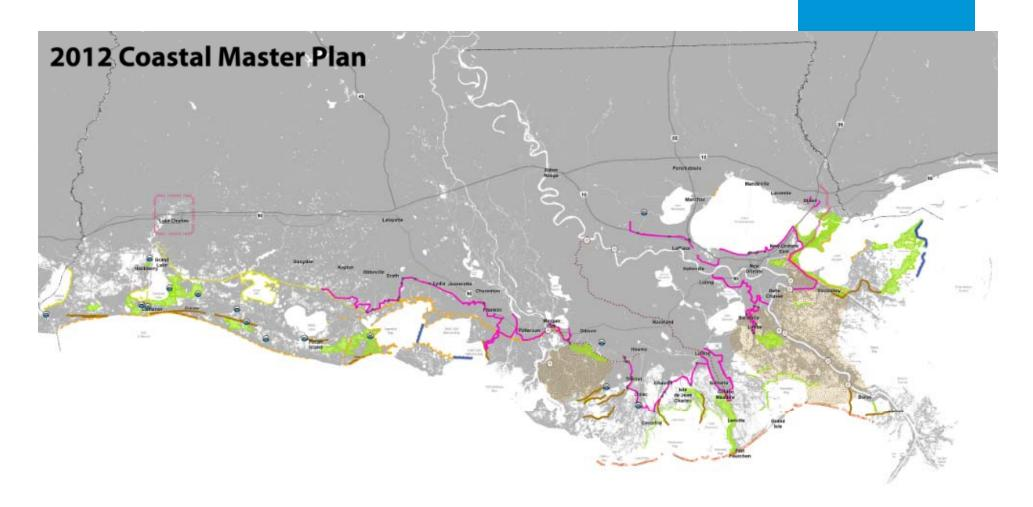
- 5 miles of 30 inch dredge pipe, no booster pumps;
- 100 acres of marsh and dune creation;
- 1-2 miles barrier island;
- \$ 20-30 M projects with one funding source;

Now...:

- 22 miles of 30 inch dredge pipe, 4 booster pumps;
- 1st hopper dredge project in 2013;
- 1st use of Ship Shoal in 2013 (20+ miles offshore);
- 500 + acres Marsh and Dune Creation;
- 3-7 miles barrier island;
- 1st \$100 Million + contract for restoration;
- 1st single contract of over 10 MCY for restoration;
- Multiple funding sources; Combining projects for efficiency;
- 1st dredging from Mississippi River 2010, now 5;
- 1st dredging from Mississippi River to -70 NAVD, now to -90 NAVD;
- 1st use of electric booster pump;



committed to our coast



Projects Included:





Past Construction

×

A



committed to our coast

7

1150



Total Project Budget\$56,281,276Volume (CY)3,4 MillionConstruction Completion DateAugust 2013Funding ProgramsCWPPRA/Berm to Barrier



Volume (CY) 4.5 Million Construction Completion Date December 2012 Funding Programs CWPPRA



Total Project Budget\$44,716,752Volume (CY)2.5 MillionConstruction Completion DateAugust 2013Funding ProgramsBerm to Barrier

West Belle Pass Barrier Headland Restoration (TE-52)



Cameron Parish Shoreline Restoration (CS-33)



Total Project Budget Volume (CY) Construction Completion Date Funding Program \$45.8 million2MFebruary 2014State Surplus

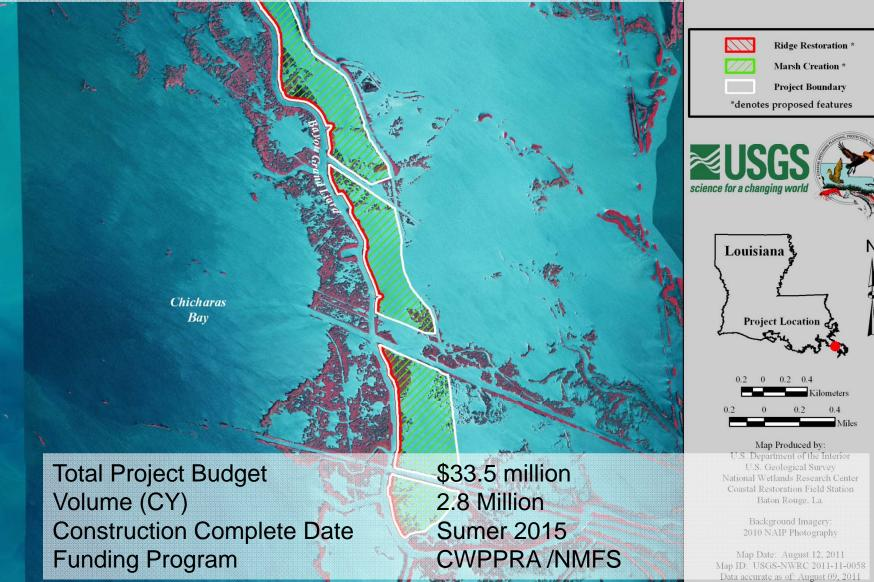
Caminada Headland Beach and Dune Restoration (BA-45)






Grand Liard Ridge and Marsh Restoration (BA- 68)


Grand Liard Ridge and Marsh Restoration (BA-68)



Surplus Marsh Creation Near Freshwater Bayou (ME-25 SF)

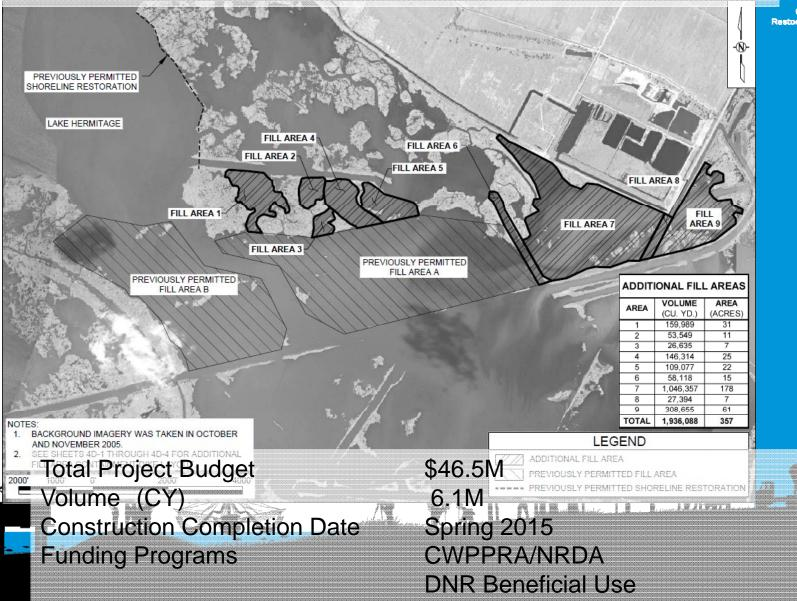


Sabine Refuge Marsh Creation Cycles 4 & 5 (CS-28)





LAKE HERMITAGE MARSH CREATION (BA-42/BA-141)





Under Construction

×

M




committed to our coast

7

1150

South Lake Lery Shoreline and Marsh Restoration (BS-16)



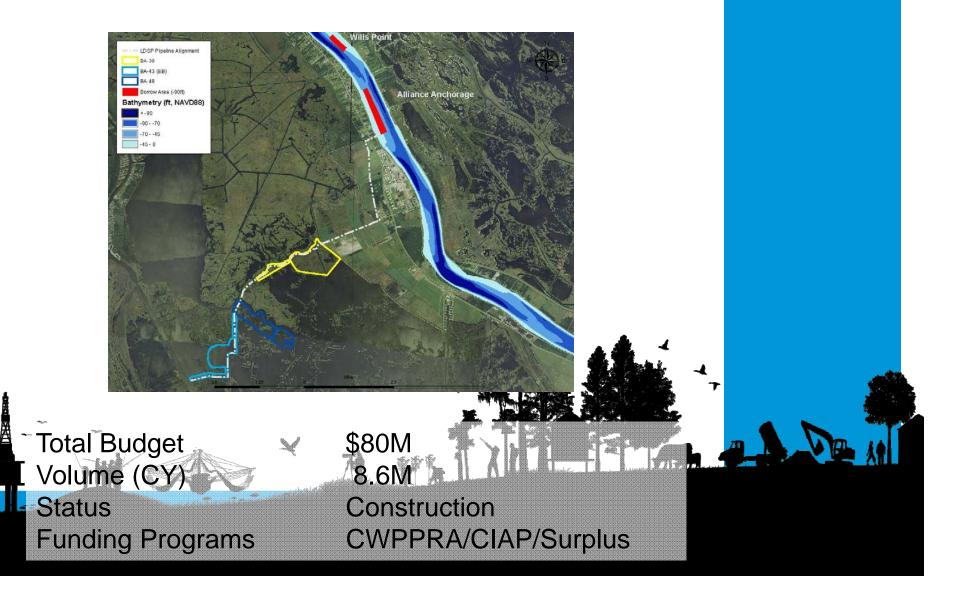
Caminada Headland Beach and Dune Restoration Increment 2 (BA-143)





LDSP (BA-43) and Bayou Dupont (BA-48)





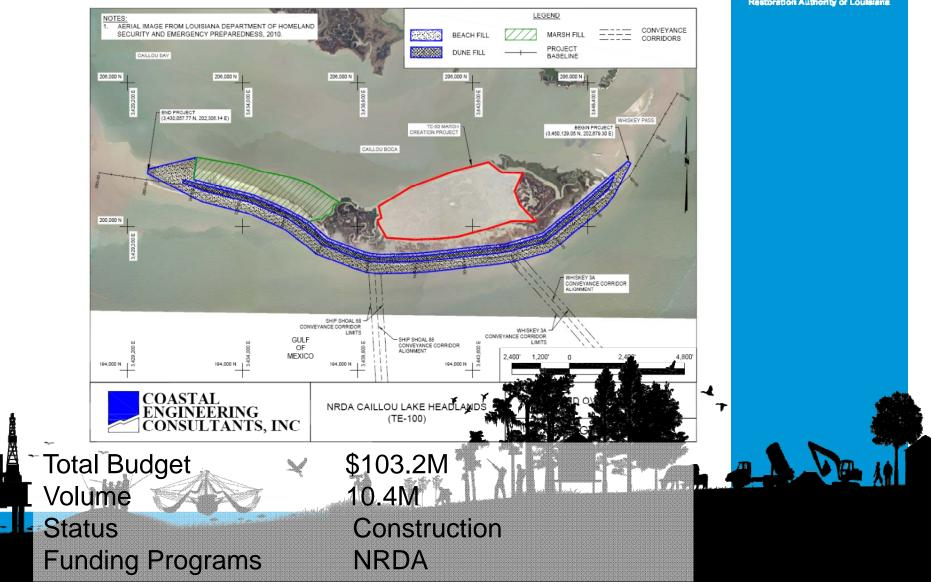
Shell Island West (BA-111)





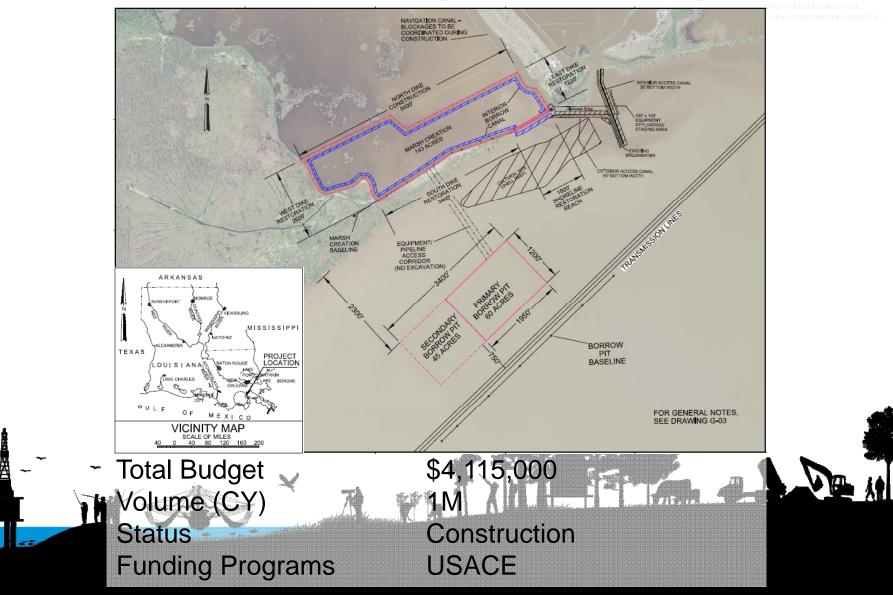


NRDA Caillou Lake Headlands (TE-100)

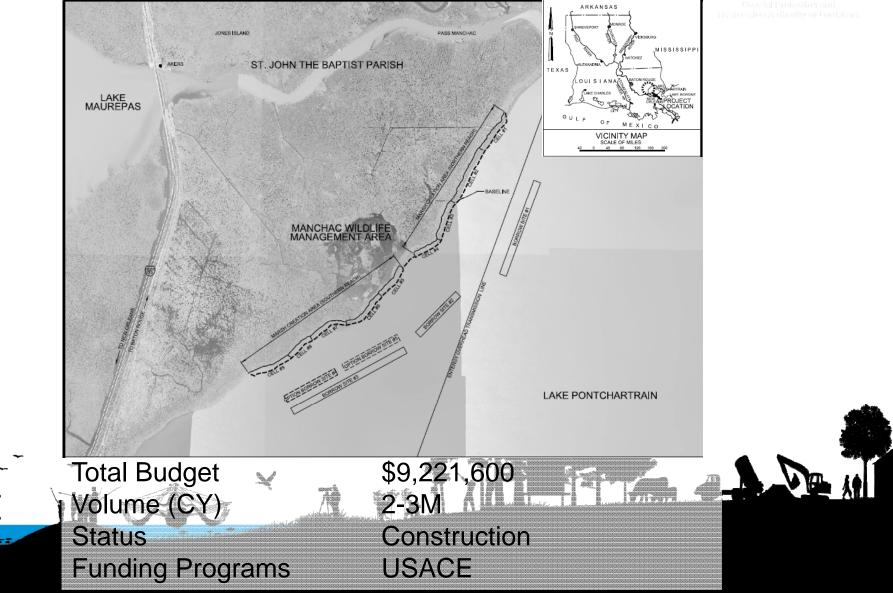


HSDRRS LPV Mitigation – Milton Island Marsh Creation (LPV-EVM-08)





Previously Authorized Mitigation LPV – Manchac (LPV-EVM-02a) (PO-





Future Construction

¥

M



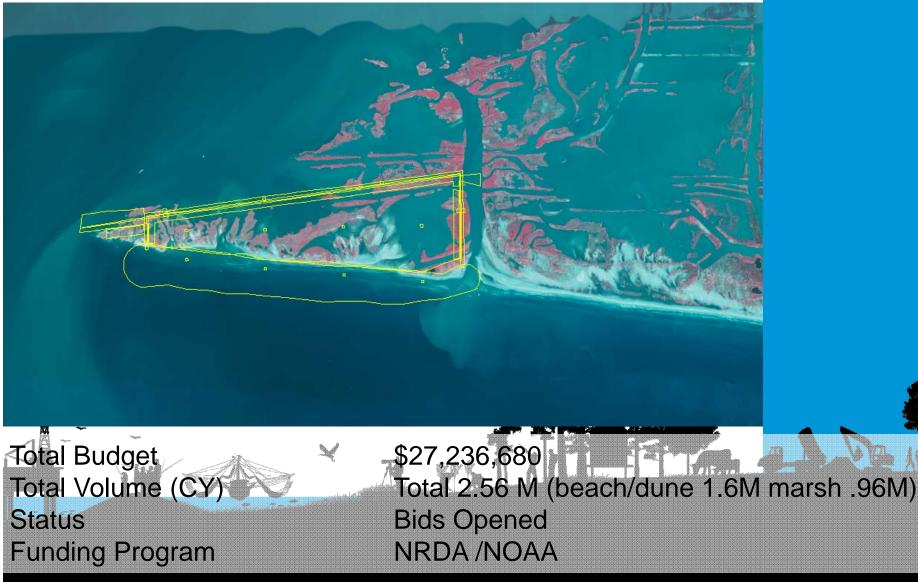
committed to our coast

7

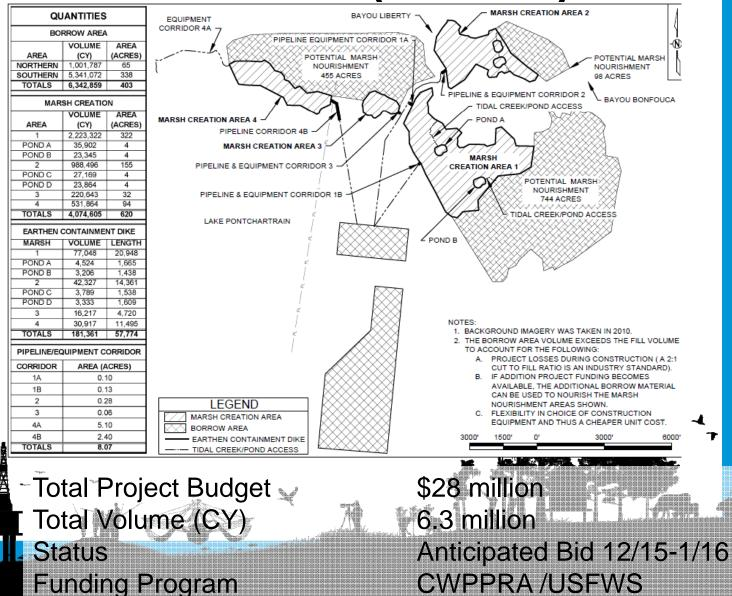
116

Cheniere Ronquille Barrier Island Restoration (BA-76)





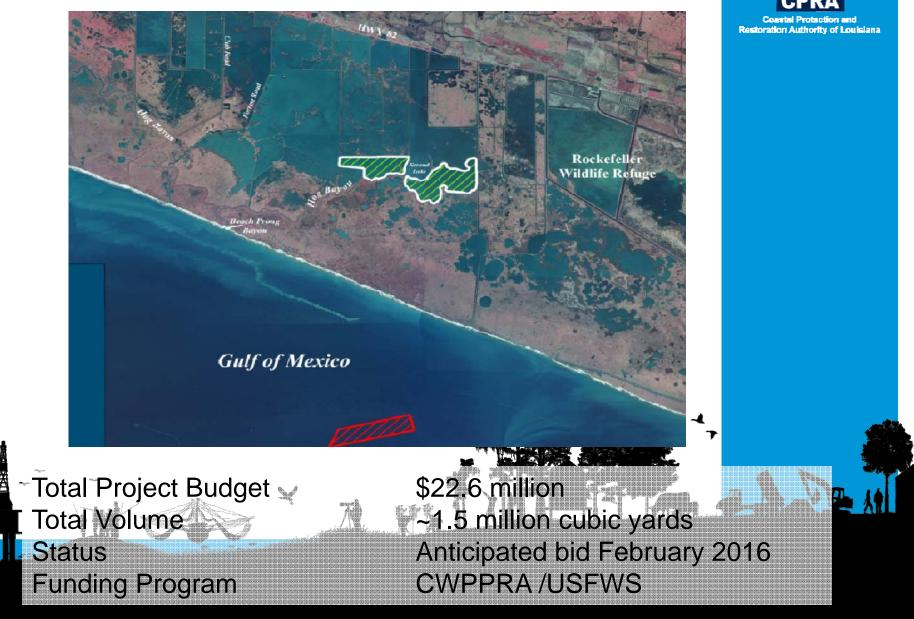
Bayou Bonfouca Marsh Creation (PO-0104)



CWPPRA/USFWS

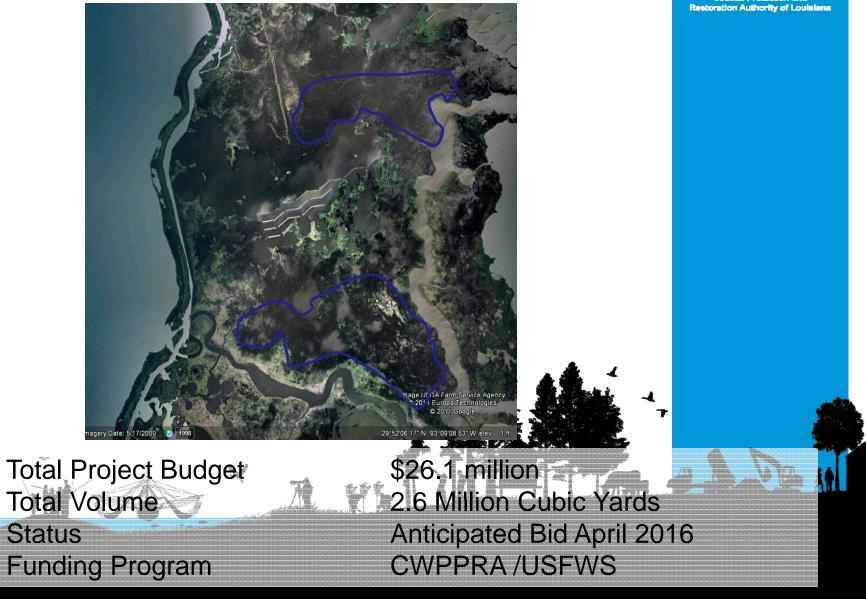


South Grand Chenier Marsh Creation (ME-20)

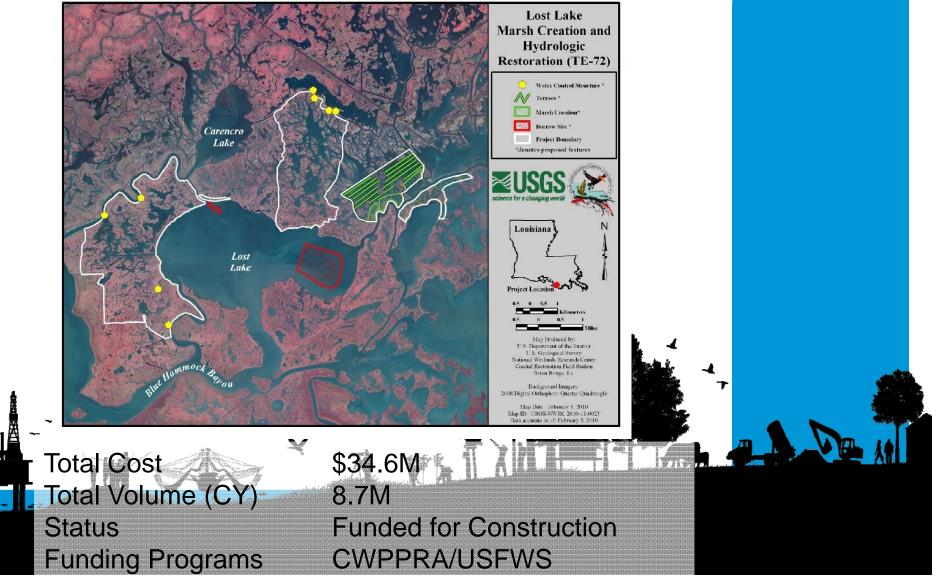


Cameron Creole Grand Bayou Marsh Creation (CS-54)





Lost Lake Marsh Creation and Hydrologic Restoration (TE-72)



Coastal Protection and Restoration Authority of Louisiana

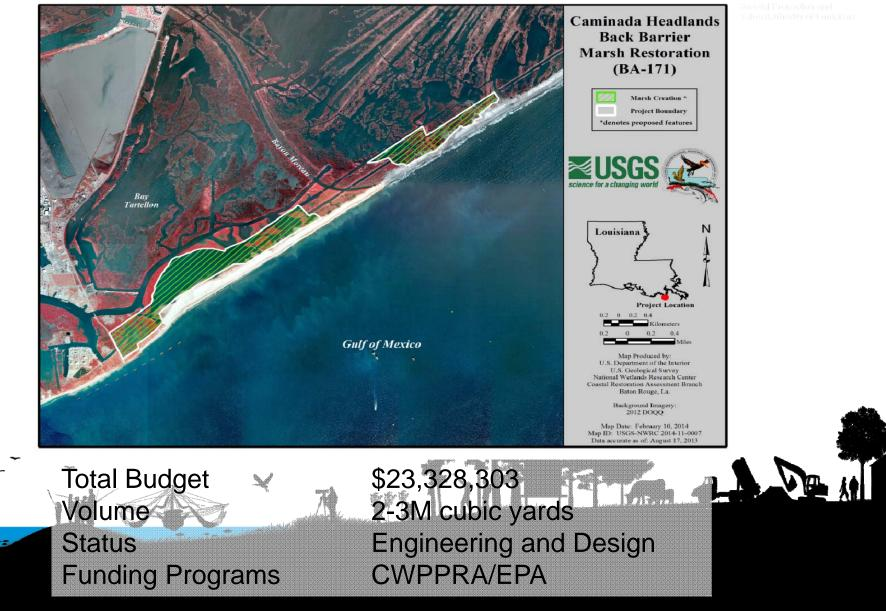
Oyster Bayou Marsh Restoration (CS-59)





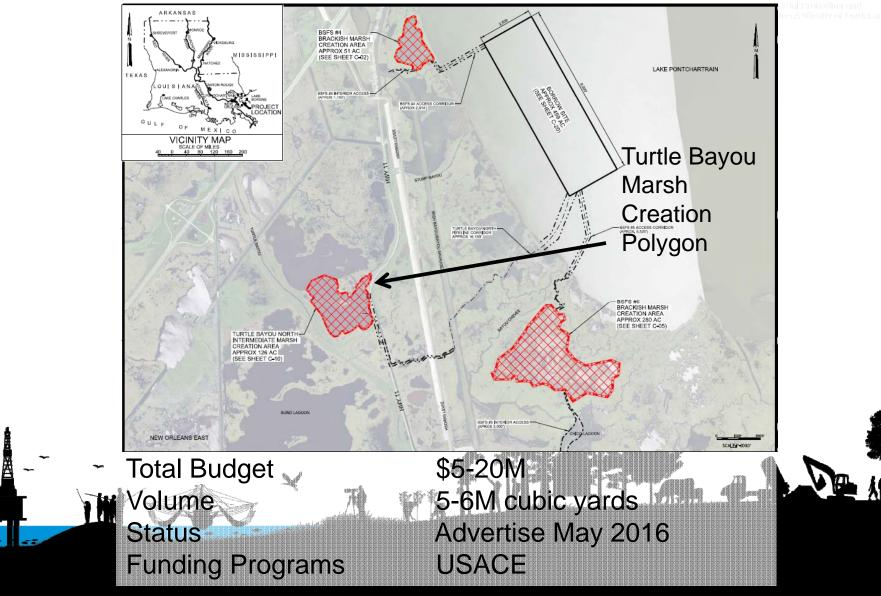
Caminada Headlands Back Barrier Marsh Creation (BA-171)





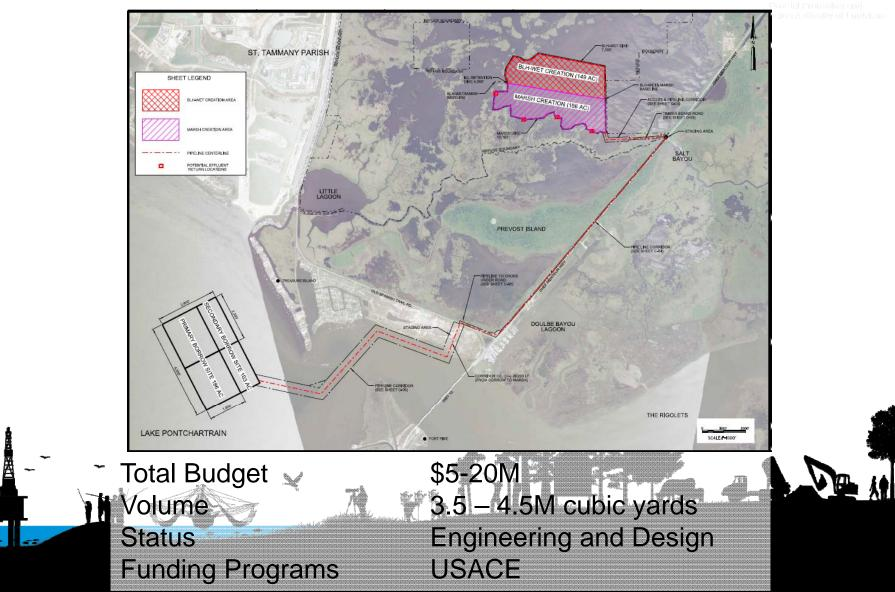
HSDRRS LPV Mitigation – Turtle Bayou (LPV-EVM-10) (PO-121)





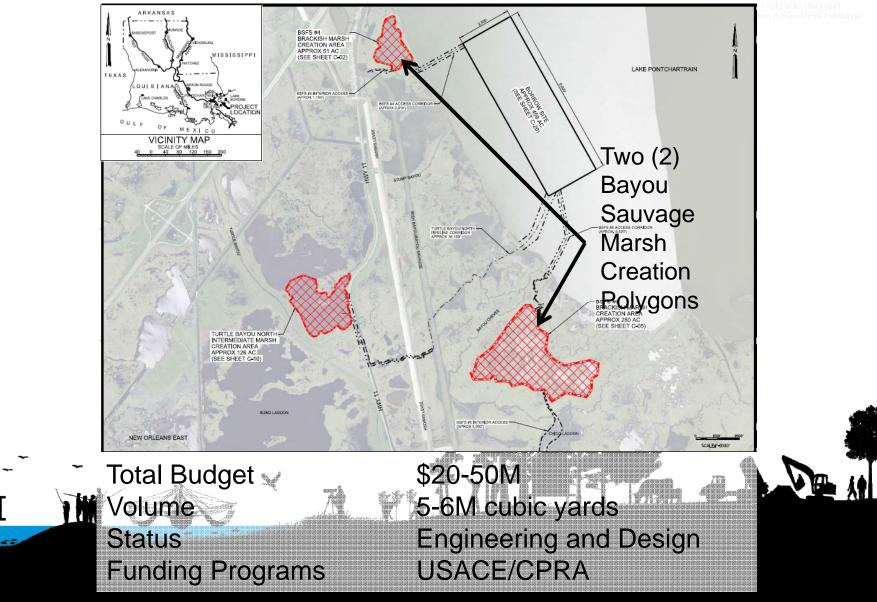
HSDRRS LPV Mitigation – New Zydeco Ridge (LPV-EVM-11) (PO-





HSDRRS LPV Mitigation – Bayou Sauvage Flood Side Marsh (LPV-





East Timbalier Island Restoration (TE-118)





