NEW ORLEANS DISTRICT DREDGING SCHEDULE

Fiscal Year 2019



US Army Corps of Engineers BUILDING STRONG_®

FY 2019 MVN Contract Dredging Schedule

Project	Manager	Oct	Nov	Dec	Jan	Feb	Mar	Apr	May	Jun	Jul	Aug	Sep
Mississippi River - Southwest Pass HDR #6-2018	Kornick												
Mississippi River - Southwest Pass CDR #3-2018	Kornick												
Calcasieu River & Pass Bar Channel HDR #1-2018	Falk												
Bayou Lafourche	Newman												
Mississippi River - Outlets at Venice Baptiste Collette	Newman												
Atchafalaya River Bayou Chene	Connell												
Mississippi River - Southwest Pass HDR #1-2019	Kornick												
Mississippi River - Southwest Pass HDR #2-2019	Kornick												
Mississippi River - Southwest Pass HDR #3-2019	Kornick												
New Orleans Harbor CDR #1-2019	Kornick												
Atchafalaya Basin, GIWW, & Misc. IDIQ	Connell / Landry												
Calcasieu River & Pass Miles 17-36 & Devil's Elbow	Falk												





CALCASIEU RIVER Bar Channel

Type of Equipment: Hopper Schedule: January 1 – April 30, 2019 Depth: 42 ft **Width:** 800 ft **Quantity:** 6.5 Million Cubic Yards **Placement Areas:** Agitation & ODMDS Last Dredged: 2018



Operations Manager: Tracy Falk 504-862-2971

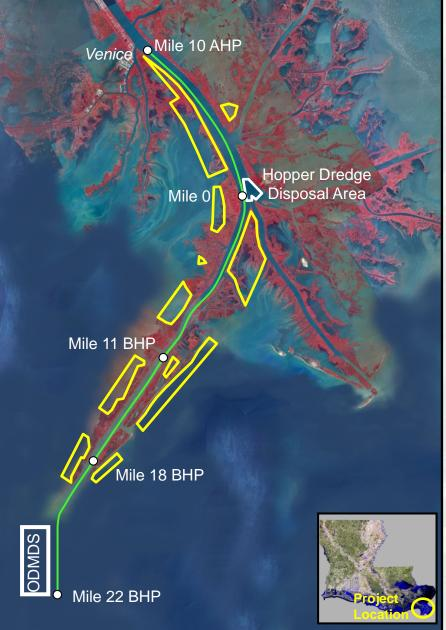


CALCASIEU RIVER Miles 17-36 & Devil's Elbow

Type of Equipment: Cutterhead Schedule: Sept 2019 - Aug 2020 Depth: 40 ft Width: 400 ft Quantity: 4.5 Million Cubic Yards Placement Area: Upland CDFs Last Dredged: 2018



Operations Manager: Tracy Falk 504-862-2971



MISSISSIPPI RIVER Southwest Pass

Type of Equipment: Hopper/Cutterhead
Schedule: based on river conditions
Depth: 48.5 ft
Width: 600 ft – 750 ft
Quantity: 17 Million Cubic Yards
Placement Areas: Open Water, Wetland Development
Hopper Dredge Disposal Area (HDDA)
Ocean Disposal Site (ODMDS)

- Beneficial Use

Last Dredged: 2018



Operations Manager: Michelle Kornick 504-862-1842

MISSISSIPPI RIVER New Orleans Harbor Algiers, Harvey & IHNC Lock Forebays New Orleans Harbor #1-2019



Type of Equipment: Cutterhead

Schedule: based on river conditions

Depth: 15 ft to 35 ft

Quantity: NO Harbor – 800k cy Locks – 100k cy

Placement Area: Open Water

Last Dredged: 2018



Operations Manager: Michelle Kornick (NO Harbor) 504-862-1842 Vic Landry (GIWW Locks) 504-862-2407



BAPTISTE COLLETTE Bar Channel

Type of Equipment: Cutterhead Schedule: Jan. 20 – Apr. 20, 2019

Depth: 16 ft

Width: 250 ft

Quantity: 1.2 Million Cubic Yards

Placement Areas: Bird Islands, Wetland Development

Last Dredged: 2018



Operations Manager: Ray Newman 504-862-2050

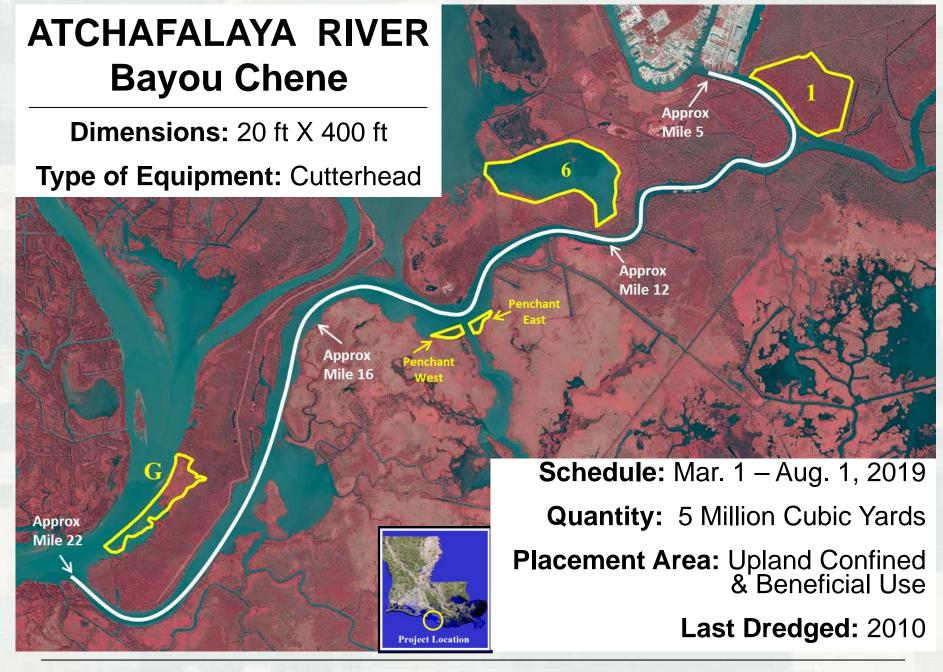


BAYOU LAFOURCHE Bar Channel

Type of Equipment: Cutterhead Schedule: Jan. 10 – Mar. 31, 2019 Depth: 27 - 30 ft Width: 300 ft **Quantity:** 1 Million Cubic Yards Placement Areas: Beach Nourishment Last Dredged: 2017

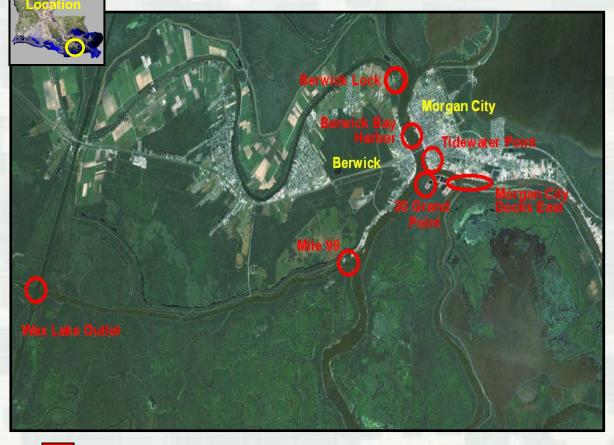


Operations Manager: Ray Newman 504-862-2050



Operations Manager: Tim Connell 504-862-2360

ATCHAFALAYA BASIN GIWW & MISC PROJECTS



Type of Equipment: Cutterhead Schedule: Jul - Oct 2019 Depth: 12 ft to 16 ft Width: Various Quantity: 1.2M cy Placement Areas: Open Water Sand Pits (Berwick Harbor) Last Dredged: 2018

Dredging Region

Dredging Locations: Berwick Bay Harbor, Berwick Lock, Tidewater Point, 20 Grand Point, Morgan City Docks East, Mile 99, Wax Lake Outlet (continued on next slide)



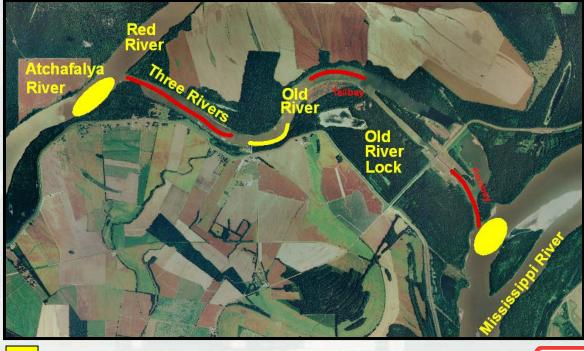
Operations Managers: Atchafalaya, Tim Connell 504-862-2360 GIWW, Vic Landry 504-862-2407 Old River, Russell Beauvais 225-492-2169





ATCHAFALAYA BASIN GIWW & MISC PROJECTS (continued)

Dredging Locations: Port Allen Lock Forebay, Baton Rouge Harbor (Devil's Swamp), Old River Lock Forebay & Tailbay and Three Rivers



Open Water Placement Dredging Region



Operations Managers: Atchafalaya, Tim Connell 504-862-2360 GIWW, Vic Landry 504-862-2407 Old River, Russell Beauvais 225-492-2169