NEW ORLEANS DISTRICT DREDGING SCHEDULE

AANA.

FY 2017

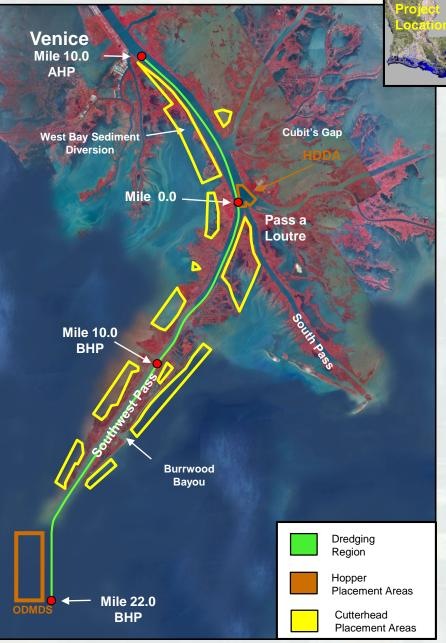


US Army Corps of Engineers BUILDING STRONG_®

FY 2017 MVN Contract Dredging Schedule

FY 2017 New Orleans District Contract Dredging Schedule													
Cutterheads Hoppers Dustpans													
	·	FY 2017											
Project	Manager	ост	NOV	DEC	JAN	FEB	MAR	APR	MAY	JUN	JUL	AUG	SEP
Mississippi River Southwest Pass HDR #1-17	Kornick											ļ	ļ
Mississippi River Southwest Pass Cutterhead #1-17	Kornick										<u> </u>		ļľ
Mississippi River Southwest Pass HDR #2-17	Kornick	-						1	i		ļ		ļ
Mississippi River Southwest Pass HDR #3-17	Kornick											ļ	
Mississippi River New Orleans Harbor CDR #1-17	Kornick/Landry												
Mississippi River New Orleans Harbor & Various Bars CDR #3-17 (Houma, Bayou Lafourche, & Baptiste Collette)	Newman												l
Atchafalaya Basin, GIWW, and Miscellaneous Projects IDIQ	Connell/Landry/Beauvais	;											
Atchafalaya River CDR #1-17	Connell										Ĺ		
Calcasieu River Mi. 17-34	Falk												





MISSISSIPPI RIVER Southwest Pass

Type of Equipment: Hopper / Cutterhead Schedule: Based on River Stage Depth: 45 ft **Width:** 600 ft – 750 ft **Quantity:** 17.5M cy (Annual Avg) **Placement Area: Open Water, Wetland Development** -HDDA at Head of Passes -ODMDS -Shallow open water areas located on either side of the channel Last Dredged: 2016

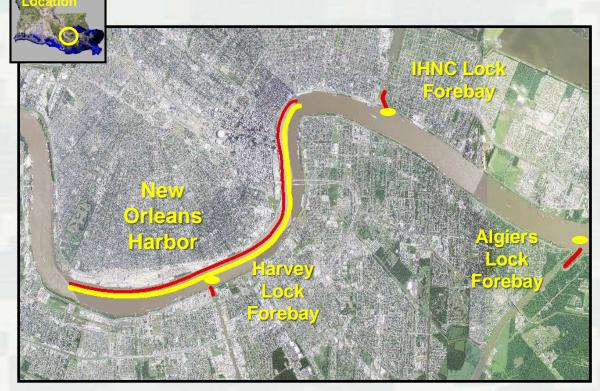


BUILDING STRONG®

Operations Manager: Michelle Kornick 504-862-1842

MISSISSIPPI RIVER

New Orleans Harbor Algiers, Harvey & IHNC Lock Forebays



Type of Equipment: Cutterhead

Schedule: Based on River Stage

Depth: Varies by location 15 ft to 35 ft

Quantity: (Annual Avg) Harbor - 500K cy Locks - 100K cy

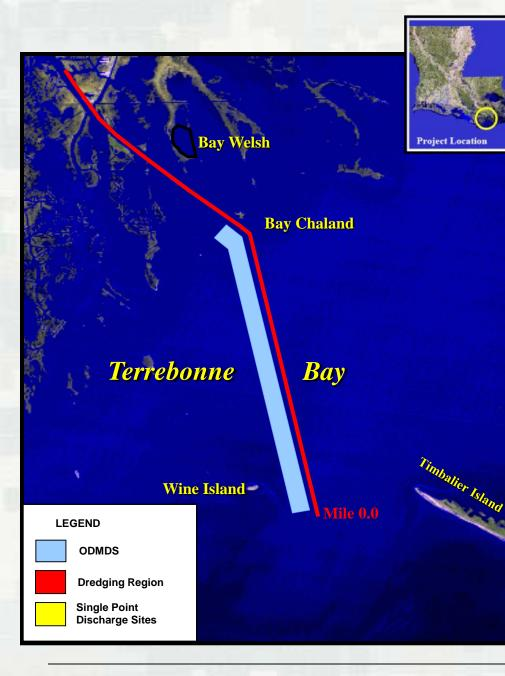
Placement Area: Open Water

Last Dredged: 2016



Open Water Placement Dredging Region

Operations Managers: Mississippi River, Michelle Kornick 504-862-1842 GIWW, Vic Landry 504-862-2407



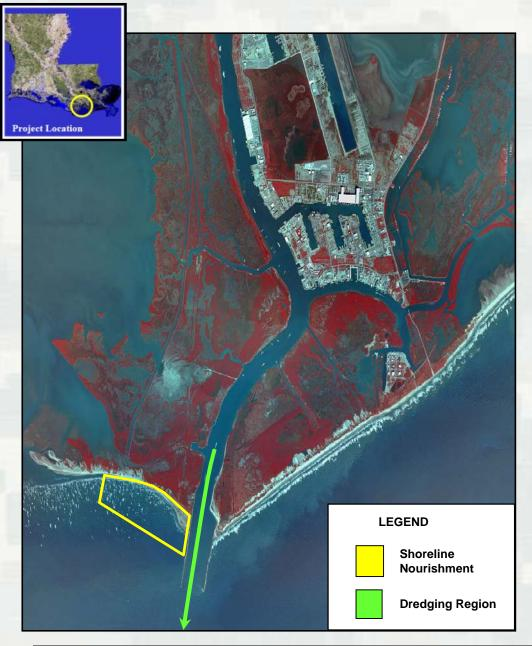
HOUMA NAVIGATION CANAL Terrebonne Bay

Mississippi River New Orleans Harbor and Various Bars #3-2016

Type of Equipment: Cutterhead Schedule: Jul 2017 Depth: 18 ft Width: 150 ft Quantity: 150K cy Placement Area: Open Water Last Dredged: 2016



Operations Manager: Ray Newman 504-862-2050



BAYOU LAFOURCHE

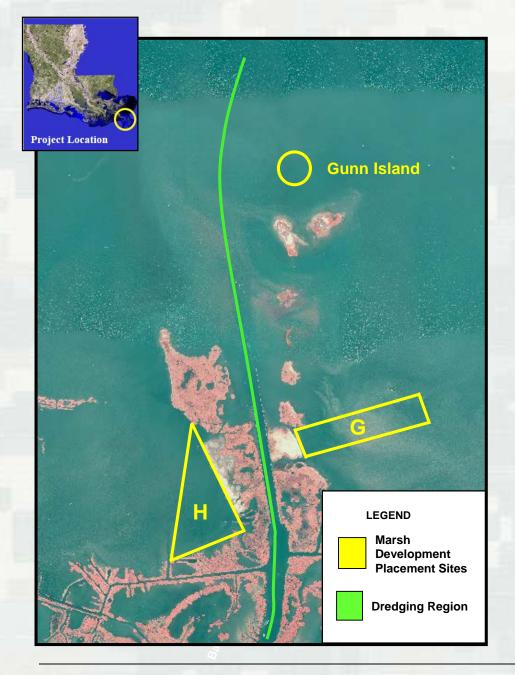
Bar Channel

Mississippi River New Orleans Harbor and Various Bars #3-2016

Type of Equipment: Cutterhead Schedule: Jul 2017 Depth: 27 ft – 30 ft Width: 300 ft Quantity: 150K cy Placement Area: Shoreline Nourishment Last Dredged: 2014



Operations Manager: Ray Newman 504-862-2050



BAPTISTE COLLETTE

Bar Channel

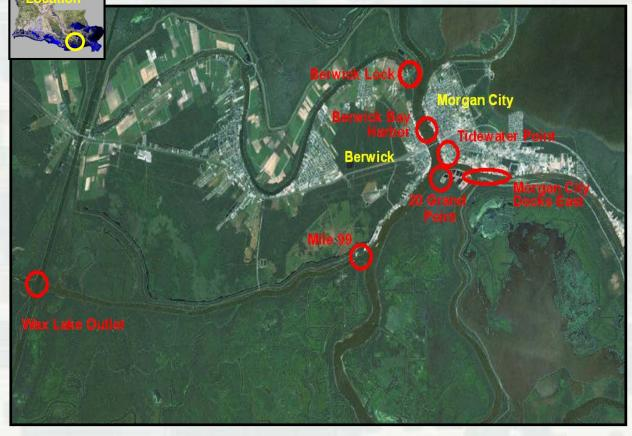
Mississippi River New Orleans Harbor and Various Bars #3-2016

Type of Equipment: Cutterhead Schedule: Aug 2017 Depth: 16 ft – 18 ft Width: 150 ft – 250 ft Quantity: 300k cy Placement Area: Wetlands Development, Bird Island Last Dredged: 2016

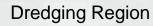


Operations Manager: Ray Newman 504-862-2050

ATCHAFALAYA BASIN GIWW & MISC PROJECTS



Type of Equipment: Cutterhead Schedule: Jun - Oct 2017 Depth: 12 ft to 16 ft Width: Various Quantity: 1.2M cy Placement Areas: Open Water Sand Pits (Berwick Harbor) Last Dredged: 2016



Dredging Locations: Berwick Bay Harbor, Berwick Lock, Tidewater Point, 20 Grand Point, Morgan City Docks East, Mile 99, Wax Lake Outlet (continued on next slide)



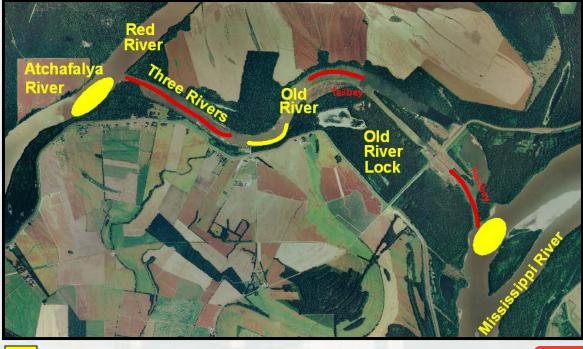
Operations Managers: Atchafalaya, Tim Connell 504-862-2360 GIWW, Vic Landry 504-862-2407 Old River, Russell Beauvais 225-492-2169





ATCHAFALAYA BASIN GIWW & MISC PROJECTS (continued)

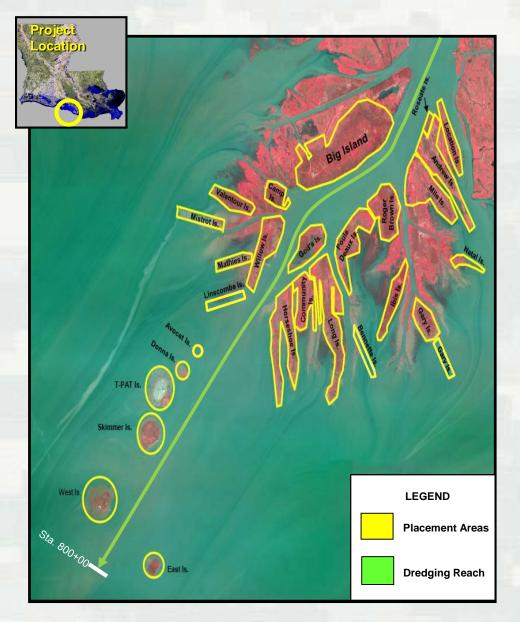
Dredging Locations: Port Allen Lock Forebay, Baton Rouge Harbor (Devil's Swamp), Old River Lock Forebay & Tailbay and Three Rivers



Open Water Placement Dredging Region



Operations Managers: Atchafalaya, Tim Connell 504-862-2360 GIWW, Vic Landry 504-862-2407 Old River, Russell Beauvais 225-492-2169



ATCHAFALAYA RIVER Bay & Bar

Type of Equipment: Cutterhead

Scheduled: Aug - Nov 2017

Quantity: 3M cy

Bay: 20 ft x 400 ft

Placement Area: Open Water Island

Creation

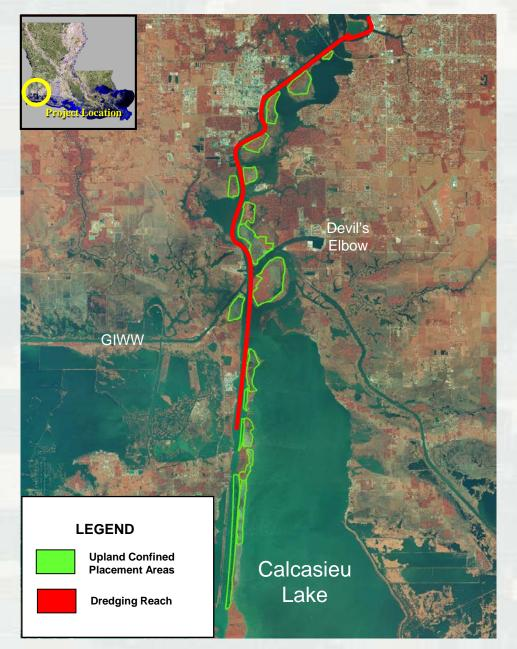
Bar: 20 ft x 400 ft

Placement Area: Bird Island

Last Dredged: 2015



Operations Manager: Tim Connell 504-862-1682



CALCASIEU RIVER Vicinity Miles 17 – 34

Type of Equipment: Cutterhead Schedule: Aug 2017 – Jun 2018 Depth: 40 ft Width: 400 ft Quantity: 4.5M cy Placement Area: Upland CDF's Last Dredged: 2016



Operations Manager: Tracy Falk 504-862-2971