Engineering with Nature: Regional Sediment Management at the Mouth of the Columbia River

Pacific Chapter WEDA Fall 2015 Conference

Jarod Norton, Project Manager

USACE Portland District

November 6, 2015

San Rafael, CA



US Army Corps of Engineers
BUILDING STRONG®





Mouth of the Columbia River— Gateway to the Columba-Snake River System

Columbia River at the Mouth, WA & OR

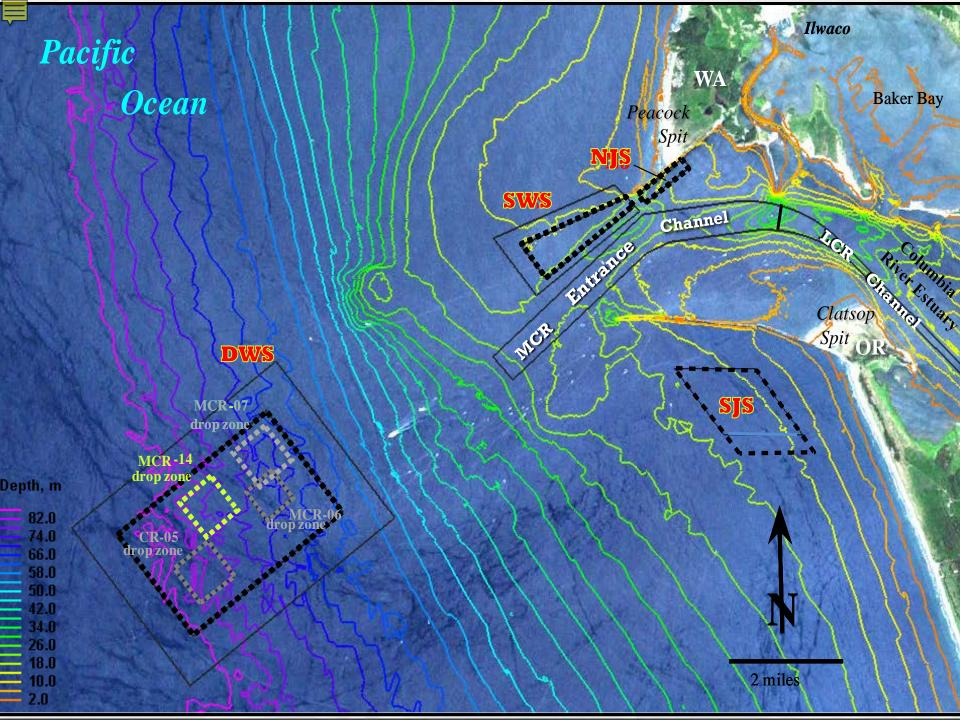
- Entrance channel 55/48 feet deep, 2640 feet wide, and 6 miles long
- Average annual dredging 3.5 MCY, June-Sept work window
- Support Columbia-Snake River Navigation System
 - > \$20 Billion worth of U.S. products and 46 million tons of cargo annually
 - Largest wheat and barley export gateway in the Nation
 - Second largest soy export gateway in the World
 - Over \$930M in commercial investments-to-date because of the deepening
 - Supports 40,000 local jobs
- Large group of stakeholders, with varying concerns (deposition depth/benthic impacts)
- Focus on the beneficial use of dredged material and Engineering with Nature to prevent 'wasting' clean sediment resources.
- Innovative monitoring program to build stakeholder trust, leverage opportunities, and collect baseline data for the addition of nearshore sites.
- Disposal Mission, responsible use of the placement sites to maximize capacity

Mouth of the Columbia River RSM Stakeholders

- National Oceanic and Atmospheric Administration (NOAA)
- Environmental Protection Agency (EPA)
- 3) Oregon Governor's Office
- 4) Washington Governor's Office
- 5) WA Department of Ecology (WDOE)
- 6) Columbia River Crab Fishers Association (CRCFA)
- Washington Department of Natural Resources (WDNR)
- Oregon Dept. of Land Conservation and Development (ODLCD)
- 9) Oregon Sea Grant
- 10) Portland State University
- 11) Oregon State University
- 12) Oregon Health Sciences University
- 13) National Policy Consensus Center
- 14) Oregon Department of Environmental Quality (ODEQ)

- 15) Port of Astoria
- 16) Port of Ilwaco
- 17) Port of Chinook
- 18) Pacific County, WA
- 19) Clatsop County, OR
- 20) Oregon Department of State Lands (ODSL)
- 21) US Fish and Wildlife Service (USFWS)
- 22) Oregon Department of Fish and Wildlife (ODFW)
- 23) Washington Department of Fish & Wildlife (WDFW)
- 24) Lower Columbia Solutions Group (LCSG)
- 25) Institute for Natural Resources
- 26) Center for Public Service





South Jetty Site Operational Placement Process

- 2004 Oregon Nearshore Beneficial Use Project initiated to collaboratively address the depletion of sand in the nearshore environment south of the MCR South Jetty
- 2005 First Science-Policy Workshop was held. Additional workshops held in 2007, 2009, and 2010
- 2006 Pilot Placement Project at SJS by the ESSAYONS
- 2008 Sediment Tracer Study
- 2010 Initiate Environmental Clearances
- 2011 RSMP Completed
- 2012 Operational Placement at the SJS (initiated in 2014)





Monitoring Program

Benthic Surveys

- Use of the NOAA benthic video sled to enable quantification of macrofaunal abundances and distributions.
- Conduct benthic surveys at control and dredge material deposition sites spanning the operations period.
- Analysis includes extracting organism abundance data from digital video logs and testing for significance in a BACI statistical design.

Crab Mortality and Motility

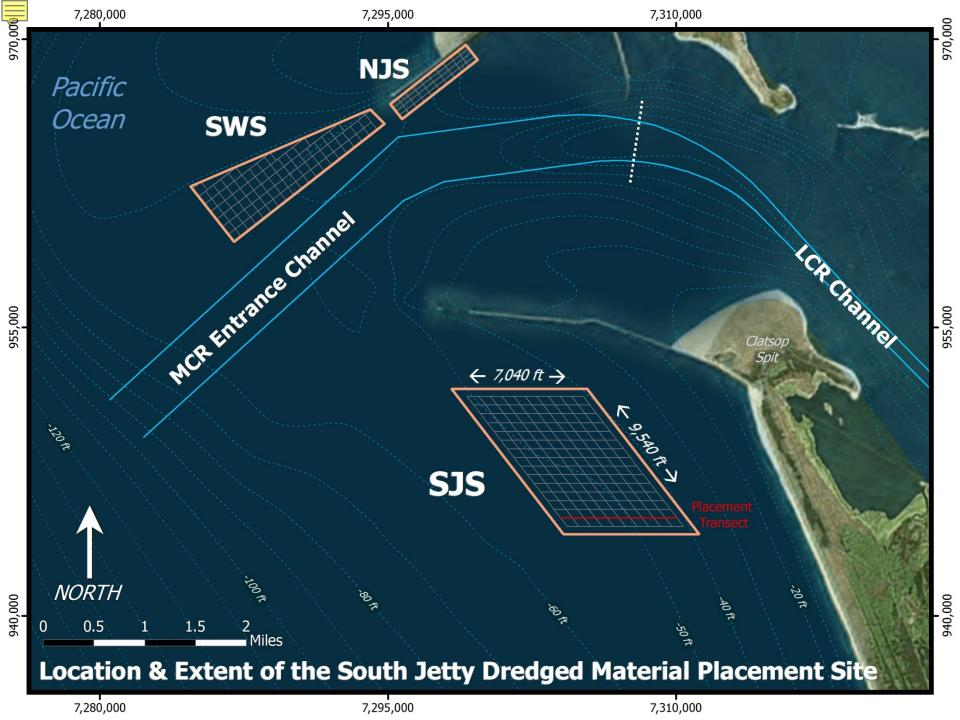
- Deploy acoustic receiver moorings at control and impact sites.
- Catch, tag, release and monitor crab movements during and after dredge material deposition events.
- Analysis of crab positions.
- Campod Deployment

Models, Tools, Databases, etc

- Sediment Profile Imaging Photography (SPI)
- Multi-beam survey data
- Acoustic telemetry to evaluate survival of Dungeness crabs
- Benthic video sled to assess the presence of benthic species
- Benthic Algorithm Development

Benefits

- Keep sediment in the littoral cell
- Slowing the erosion of Clatsop Spit
- Maintain Jetty Foundation/Root
- Reduced costs to the dredging program
- Increased habitat opportunities
- Distribute material between a network of sites
- Reducing the likelihood of mounding in the nearshore sites



Environmental Buoy

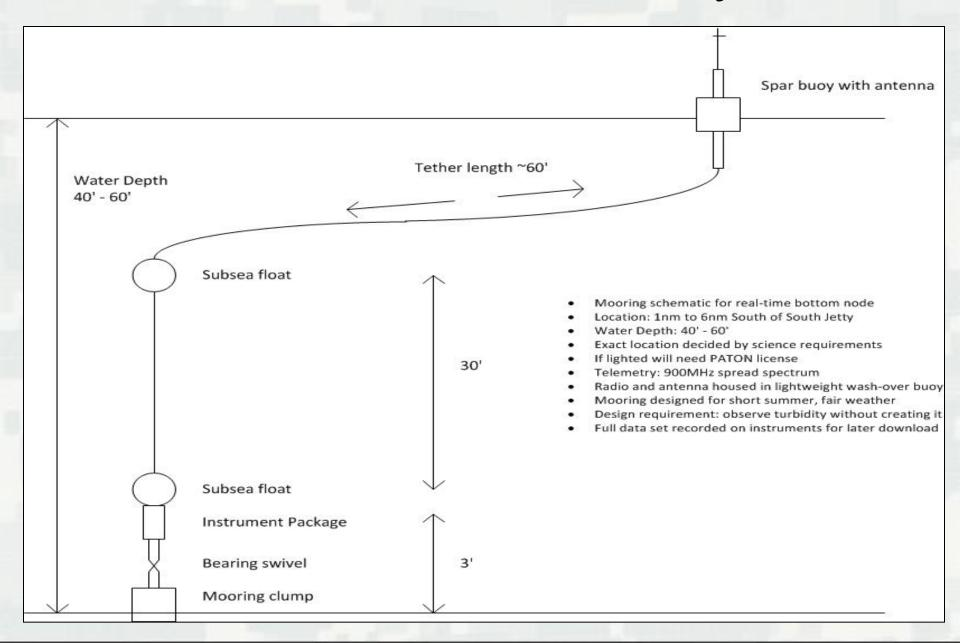
- Prevalent phytoplankton blooms in previous years wasted resources
- Deployed by the Center for Coastal Margin Observation and Prediction (CMOP) Science and Technology University Research Network (SATURN)
- Provides real-time conditions in the SJS allow monitoring during optimal conditions

Reporting Properties:

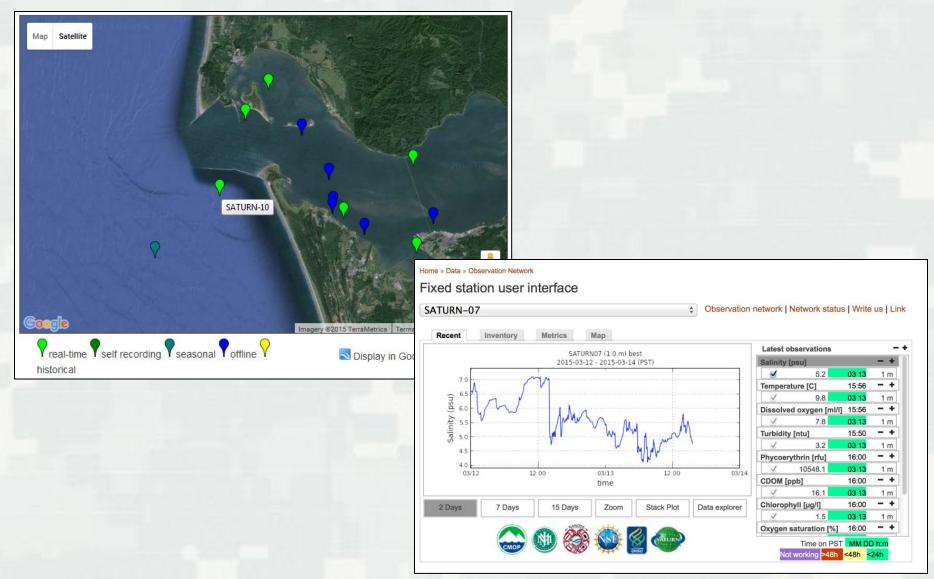
- Salinity
- Temperature
- Dissolved oxygen
- Conductivity
- Turbidity
- Chlorophyll Fluorescence
- Wind information
- National Buoy Data Center (NBDC)



Environmental Buoy




Environmental Buoy



Benthic Video Sled Surveys

- Use of the NOAA benthic video sled to enable qualitative view of macrofaunal abundances and distributions.
- Conduct benthic surveys at control and dredge material deposition sites spanning the operations period.
- Analysis includes extracting organism abundance data from digital video logs and testing for significance in a BACI statistical design.
- MBARI to develop Automated Event Detection and Classification (AVEDac) Software
- Replaces trawls
- Exploratory surveys to the north for possible expansion of nearshore placement network






Benthic Video Sled




Benthic Video Sled



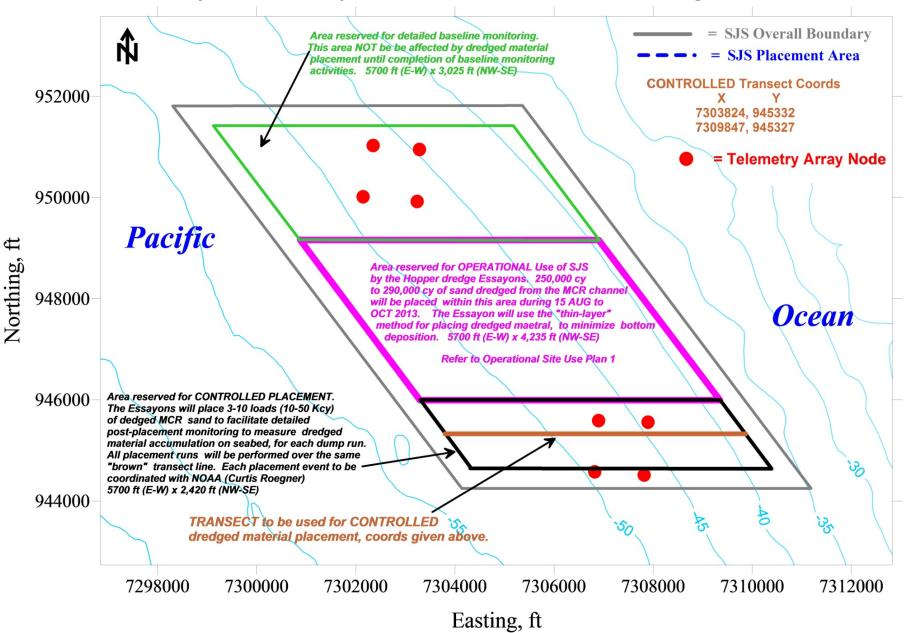
<u>Automated Event Detection and Classification</u> (AVEDac) Software

- Developed by MBARI, Caltech, and USC for analysis of ROV video
- Software is capable of tracking objects of interest through video frames
- Continued development of the software to review video and classify species
- Quality Control by OSU graduate student
- Once developed it should reduce labor requirement

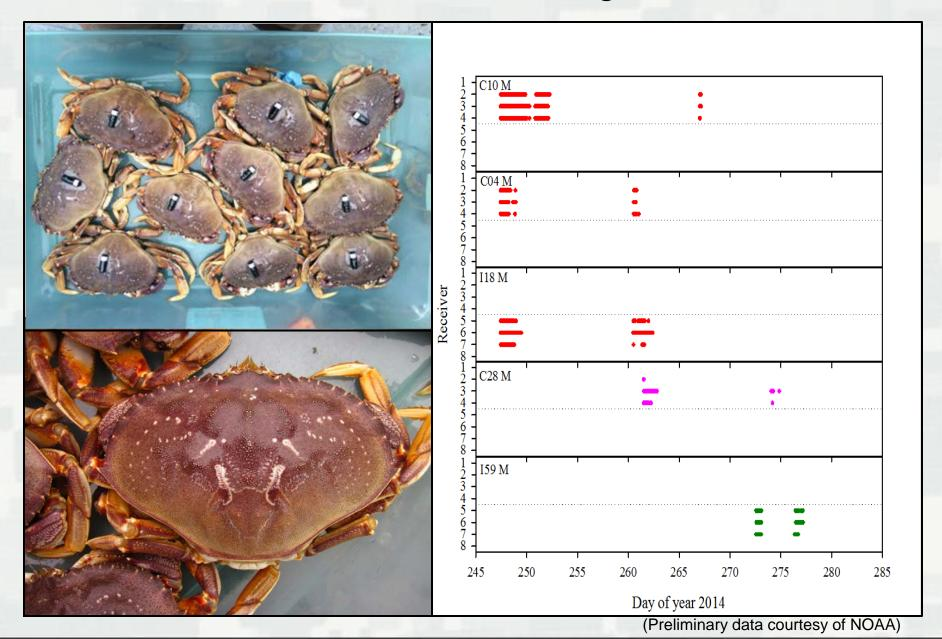


MCR South Jetty Site - SJS (CWA 404)

Layout For Phased Implementation of Initial Site Utilzation & Monitoring Plan 2014



Acoustic Crab Tags

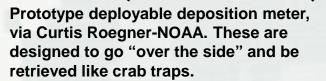


Deposition Monitoring Instruments (Campods)

- Measure material deposition following placement by dredge ESSAYONS (target 5cm)
- Monitoring crab response to placement (mortality at 10cm burial)
- Capture baseline conditions in the SJS









A Gopro camera, attached to the deposition meter mount, can record the deposition event.



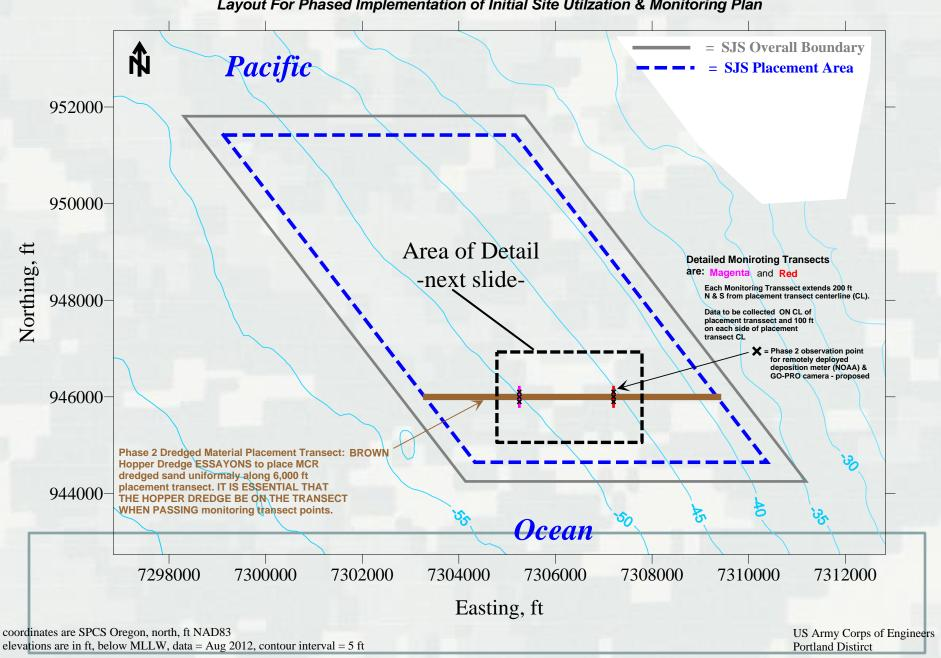


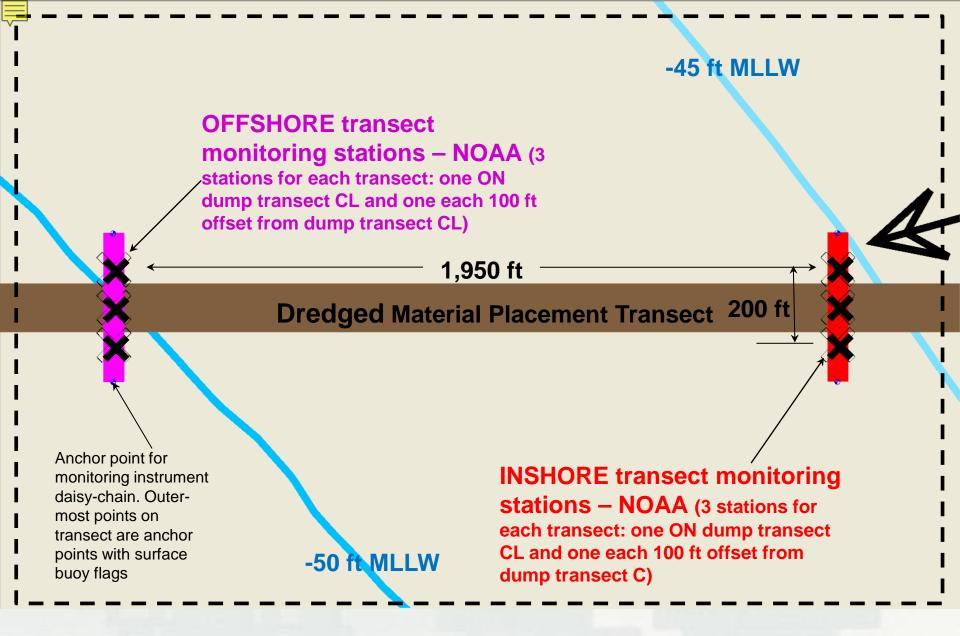
COURTESY OF CURTIS ROEGNER-NOAA



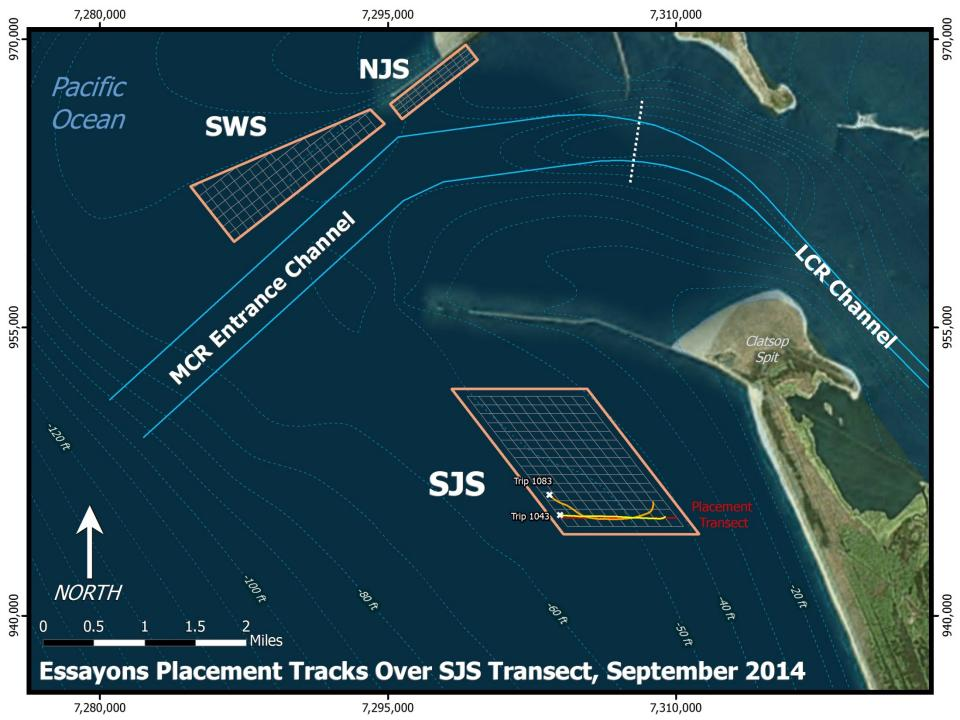
MCR South Jetty Site - SJS (CWA 404)





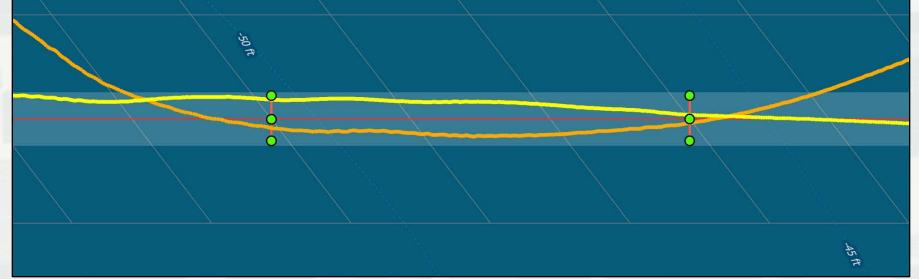


Close-up View of SJS Phase II - Monitoring Transect Details







MCR vids











Acoustic Doppler Current Profiler (ADCP)




ADCP Data Collection

Data collection includes:

- Measured currents through the water column
- Directional waves
- Suspended sediments
- Bottom current regime
- The intent of the data collection is to measure dredge material plume velocities and suspended sediments
- Infer impacts to benthic communities based on lab results



SJS Difference Plot 2014







Conclusions/Limitations

- Critical need for on-going stakeholder engagement
- Measurements of benthic response to dredged material placement
- Expand network of nearshore sites
- Continue developing innovative monitoring techniques
- AVEDac software needs work to be fully operational
- On-going operational placement of 300kcy
- Monitoring the migration of material from the nearshore site to the beach
- Passive acoustic detections



